NATIONAL ORGANIZATION SONS OF UNION VETERANS OF THE CIVIL WAR

CIVIL WAR MEMORIAL ASSESSMENT FORM

PLEASE:

- 1. Type or print, using a ball-point pen, when filling out this form. Legibility is critical.
- Do not guess at the information. An answer of, "Unknown," is more helpful. .Include a photograph of each viewable side and label it with name & direction of view.

- Thank You.

Type of Memorial

Monument with Sculpture	Monument with Cannon	
XXX. Monument without Sculpture	Historical Marker Plaqu	Je
Other (flag pole, G.A.R. buildings, stained glass window	vs, etc.)	

Affiliation

G.A.R. (Post Name & No. G.A.R. Pierce Post No 227, G.A.R. Dept., IA)	M.O.L.L.U.S
SUVCW (Camp Name & No.)	(Please describe below)
WRC (Corps Name & No.)	
ASUVCW (Aux Name & No.)	
DUVCW (Tent Name & No.)	
LGAR (Circle Name & No.)	
Other		

Original Dedication Date ______ Please consult any/all newspaper archives for a local paper's article that would have information on the *first* dedication ceremony and/or other facts on the memorial. Please submit a copy of your findings with full identification of the paper & date of publication. Thank you.

Location

The Memorial is current Street/Road address o	of Glasgow village			
City/Village Glasgow	Round Prairie	County	Jefferson	
State Iowa				

The front of the Memorial faces: XXX North ____ South ____ East ____ West

Government Body, Agency, or Individual Owner (of private cemetery that Memorial is located in)

1 2 3 1 3 3 S - B	metery Association, Inc. address below for President: Ben Bow	ABE				
	803 East Harvest Drive					City
	Mt Pleasant	State	e lowa	Zip Code	52641	Contact Person
Ben Bower	Teleph	one()	319-385-935	3	_	

If the Memorial has been moved, please list former location(s).

>This form may be photocopied.<

©2007-2011 Sons of Union Veterans of the Civil War, a Corporation.

Physical Details

Material of Monument or base under a Sculpture or Cannon = <u>xx</u> Stone ____ Concrete ____ Metal ____ Undetermined If known, name specific material (color of granite, marble, etc.) Grey

SUVCW -- CIVIL WAR

Material of the Sculpture = <u>xx</u> Stone <u>Concrete</u> Metal <u>Undetermined</u> If known, name specific material (color of granite, marble, etc.) <u>If the Sculpture is of metal, is it solid cast or "hollow?" <u>Undetermined</u></u>

Material of Plaque or Historical Marker / Tablet = Granite

Markings on Left Trunion_____ Right Trunion _____ Is inert ammunition a part of the Memorial? _____ If so, describe ______

 Approximate Dimensions (indicate unit of measure) - taken from tallest / widest points

 Monument or Base: Height
 9'
 Width
 43*
 Depth
 43*
 or Diameter

 Sculpture: Height
 Width
 Depth
 or Diameter

For Memorials with multiple Sculptures, please record this information on a separate sheet of paper for each statue and attach to this form. Please describe the "pose" of each statue and any weapons/implements involved (in case your photos become separated from this form). Thank you!

Markings/Inscriptions (on stone-work / metal-work of monument, base, sculpture) Maker or Fabricator mark / name? If so, give name & location found _________ R.E. Parsons, Fairfield, Iowa

The "Dedication Text" is formed: xx cut into material ____ raised up from material face

Record the text (indicate any separation if on different sides) Please use additional sheet if necessary.

(North Face)	(West Fabe)	
IN MEMORY OF	A.R. PIERCE POST No 227	
OUR HEROES WHO SAVED	G.A.R. DEPT, IA	U
OUR COUNTRY FROM THE		
UNHOLY REBELLION OF 1861	R.E. PARSONS	
	FAIRFIELD, IA	

Environmental Setting

(The general vicinity and immediate locale surrounding a memorial can play a major role in its overall condition.) Type of Location

xx Cemetery	Park	Plaza/Courtyard
"Town Square"	Post Office	School
Municipal Building	State Capitol	Other:
Courthouse	College Campus	
Traffic Circle	Library	

>This form may be photocopied.<

©2007-2011 Sons of Union Veterans of the Civil War, a Corporation.

General Vicinity

Rural (low population, open land)	Suburban (residential, near city)
Town	Urban / Metropolitan

Immediate Locale (check as many as may apply)

- Industrial Commercial
- Street/Roadside within 20 feet ____ Tree Covered (overhanging branches)
- Protected from the elements (canopy or enclosure, indoors)
- Protected from the public (fence or other barrier)
 - Any other significant environmental factor

Farm fence around cemetery. Exposed to elements on top of a mound on top of a hill.

Condition Information

Structural Condition (check as many as may apply)

The following section applies to Monuments with Sculpture, and Monuments without Sculpture - including the base for Monuments with *Cannon*. Instability in the sculpture and its base can be detected by a number of factors. Indicators may be obvious or subtle. Visually examine the sculpture and its base.

	Sculpture	Base
If hollow, is the internal support unstable/exposed?		
(Look for signs of exterior rust)		vv
Any evidence of structural instability? (Look for cracked joints, missing mortar or caulking or plant growth)		<u></u>
Any broken or missing parts?		
(Look for elements (i.e., sword, musket, hands, arms, etc missing due to vandalism, fluctuating weather conditions, etc.)	la de la construcción de la cons	an a
Any cracks, splits, breaks or holes?		
(Also look for signs of uneven stress & weakness in the material)	3	
Surface Appearance (check as many as may apply)		
	Sculpture	Base
Black crusting	÷	
White crusting		
Etched, pitted, or otherwise corroded (on metal)		
Metallic staining (run-off from copper, iron, etc.)		(<u>111)</u>
Organic growth (moss, algae, lichen or vines)		
Chalky or powdery stone	_	10000
Granular eroding of stone		xx
Spalling of stone (surface splitting off)	(
Droppings (bird, animal, insect remains)	10	XX
Other (e.g., spray paint graffiti) - Please describe	13.	
Does water collect in recessed areas of the Memorial? Yes	No Unabl	e to tell

Surface Coating

Does there appear to be a coating? ____Yes <u>××</u>_No ___ Unable to determine If known, identify type of coating. ____Gilded ____Painted ____Varnished ____Waxed ___Unable to determine Is the coating in good condition? ____Yes ___No ____Unable to determine

Basic Surface Condition Assessment (check one)

In your opinion, what is the general appearance or condition of the Memorial? ____ Well maintained _____ Would benefit from treatment ____ In urgent need of treatment XX Unable to determine

Overall Description

Briefly describe the Memorial (affiliation / overall condition & any concern not already touched on). A annual Memorial Day program is held every year at the site of this memorial and cemetery.

Supplemental Background Information


In addition to your on-site survey, any additional information you can provide on the described Memorial will be welcomed. Please label each account with its source (author, title, publisher, date, pages). Topics include any reference to the points listed on this questionnaire, plus any previous conservation treatments - or efforts to raise money for treatment. Thank you.

Inspector Identification

Your Name	Benjamin Bower		
Address	803 East Harvest Drive		City Mt Pleasant
State Iowa	Zip Code 52641	Telephone ()
What Order	or Organization is submitter	a member of?	Glasgow Cemetery Officer

Please send this completed form to

Walt Busch, PDC, Chair

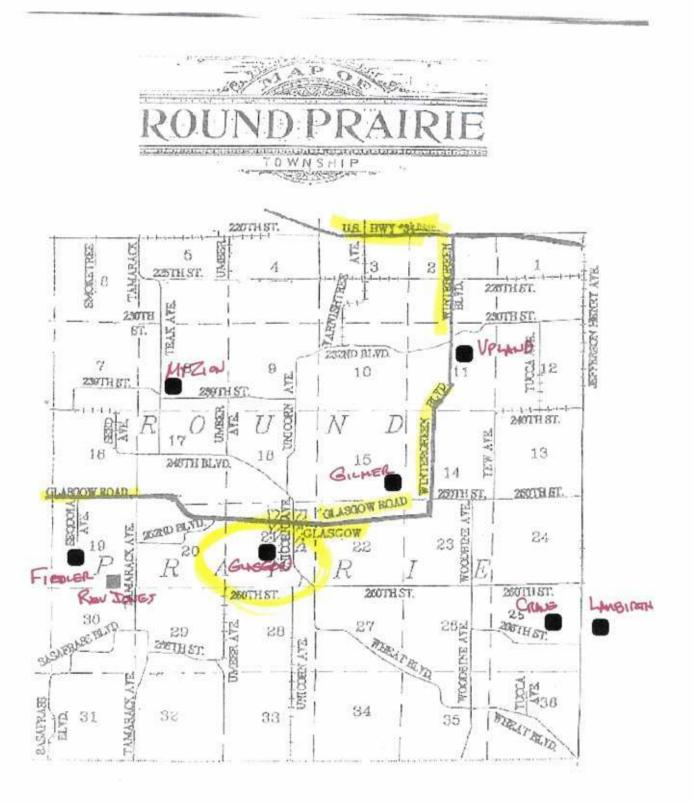



Thank you for your help, and attention to detail. SONS OF UNION V

CIVIL WAR VETERANS OF THE National Civil War Memorials Committee

>This form may be photocopied.<

©2007-2011 Sons of Union Veterans of the Civil War, a Corporation.







North FACE





NORTH FACE SHOWING ENGRAVING






EAST FACE BASE SHOWING LOOSE SHOWES



South FACE BASE



WEST FACE

SHOW, NG ENGRAV. NC









Locate a Monument - Monuments

Iowa Civil War Monuments Jefferson County: Glasgow GPS Coordinates: 40.937433 by -91.784850

Civil War Memorial

This memorial is in the Glasgow Cemetery. It is granite and stands about 8 feet high. The inscription is difficult to read but may be "In memory of our heroes who saved our country from the unholy rebellion of 1861-65." It was erected by A. R. Pierce Post No. 227, GAR. Lt. George Strong of Co. E, 2nd Iowa Infantry is buried here. He was the first Jefferson County man to sign for service and the first to die. There also is a bell tower memorial dedicated to all veterans. Glasgow is a very small town that lies just south of County Road G46 in the SE part of the County. The cemetery is SW of town. The photo of the monument was taken 12/18/07 - the photo of the bell tower was taken 8/6/10.



	curronument
FORM CWM #61	Glasgow PAGE
NATIONAL ORGANIZ	ATION
SONS OF UNION VETERANS OF	THE CIVIL WAR
CIVIL WAR MEMORIAL ASSES	SSMENT FORM
Type of Memorial (check all applicable) Monumentwith Sculpturewithout Sculpturewith Historical MarkerPlaqueOther (flag pole, G.A.R. b	th Cannon standalone Cannon uildings, stained glass windows, etc.)
Affiliation	3
CAR	RCASUVCW
If known, record name and number of post, camp, corps, auxiliary, tent, circle or ap GAR A.R. Pierce Post No 227	propriate information of other groups:
Original Dedication Date Please consult ar that would have information on the first dedication ceremony and/or other facts on t with full identification of the paper & date of publication. Thank you.	ny/all newspaper archives for a local paper's article the memorial. Please submit a copy of your findings
Location The Memorial is <i>currently</i> located at: Street/Road address or site location <u>Glasgow</u> <u>Ce</u> <u>Jw of town of Unicorn Av.</u> GPS Coordinate City/Village &/or Township <u>Glasgow</u> County <u>Jefferson</u> State <u>Tou</u>	metery es_40.937433 - 91.78485
County Jacferran Glas gen	
State Lou	Zip Code 53651
The front of the Memorial faces:North South East	West
Government Body, Agency, or Individual Owner	
Name	
City Other	
Street Address State State State Telephone (4)	Zip Code
Is Memorial on the National Register of Historic PlacesYes	✓No ID # if known
For Monuments with/without sculpture: Physical Details	
Material of Monument or base under a Sculpture or Cannon = Stone	Concrete Motel OI
in known, harne specific material (color of granite, marble, etc.)	
Material of the SculptureStone ConcreteMetalO If known, name specific material (color of granite, marble, etc.)	her Is it hollow or solid?
S771-2 6 1 1 1 1 1 1	

>This form may be photocopied.<

©2007-2015 Sons of Union Veterans of the Civil War, a Corporation

FORM CWM #61

For Historic Marker or Plaque:

Material of Plaque or Historical Marker / Tablet =

For Cannons with/without monument:

Material of Cannon = _____ Bronze ____ Iron Type of Cannon (if known)_

Markings: Muzzle			Rifled	YES	NIC
		Base Ring/Breech			NO
Left Trunion					
		Right Trunion			
Is inert ammunition a part of the Memorial?	Yes	No			

PAGE 2

[For camp/department monuments officer's use: Cannon on list of known ordnance] Yes No

For Other Memorials: (flag pole, G.A.R. buildings, stained glass windows, etc.)

What best describes the memorial

Materials of the Memorial

Complete for All Memorials

Approximate Dimensions (indicate unit of measure) - taken from tallest / widest points

S'Height 44 Width 44 Depth or Diameter

For Memorials with multiple Sculptures, please record this information on a separate sheet of paper for each statue (service, pose, etc) and attach to this form. Please describe the "pose" of each statue and any weapons/implements involved (in case your photos become separated from this form). Thank you!

Markings/Inscriptions (on stone-work / metal-work of monument, base, sculpture)

Maker or Fabricator mark / name? If so, give name & location found

Please attach legible photographs of all text &/or Record the text in the space below. Please use the addendum – narrative sheet if necessary.

see attached - very difficult to read inscription - doesn't show up on photo believe it says: In memory of our heros who saved our country from the unholy vebellion of 1861 "

>This form may be photocopied.<

Environmental Setting

(The general vicinity and immediate locale surrounding a memorial can play a major role in its overall condition.)

Type of Location	Park Municipal Building Library	Plaza/Courtyard State Capitol Other:	"Town Square" Courthouse	Post Office College Campus
General Vicinity Rural (low populat	ion, open land) Su	burban (residential, near	city) Town Urt	pan / Metropolitan
Industrial Co		apply) reet/Roadside within 20 fe enclosure, indoors) Pr		
Any other significant er	vironmental factor V .	ery tiny t	own	
[To det	ail the condition of a mon	ument used the addendu	m form for Monument's	Condition]
In addition to your on-s Please label each acco listed on this questionn	ount with its source (autho aire, plus any previous c	on I information you can prov or, title, publisher, date, pa onservation treatments - on the Monument's Condition	ages). Topics include an or efforts to raise money	y reference to the points for treatment.
	ired if you are requesting	g grant money using form	CWM-62 SUVCW Mem	orial Grant Application
Thank you.	The :	stone part a good shupe inseniption	& the mon - it is a sh is so hard to	amo that
Inspector Identification Your Name To	tion Date of D	of On-site Survey	8-21-20	the grant
Address 1654	1 Valleyview	Lane		stens
City <u>Clive</u>	1	State Lowo	Zip Code 503.	25
		of the G.A.R.? If so, Dedge Camp		
Please send this c		Walt Busch, PDC, Ch 1240 Konert Valley D Fenton, MO 63026	Dr.	
Thank you for your	r help, and attention t	o detail.		

SONS OF UNION VETERANS OF THE CIVIL WAR - CIVIL WAR MEMORIALS COMMITTEE.

>This form may be photocopied.<

PAGE 3

Iowa Civil War Monuments

Department of Iowa - Civil War Monuments

Jefferson County - Glasgow

Civil War Memorial This memorial is in the Glasgow Cemetery. It is granite and stands about 8 feet high. The inscription is difficult to med but may be "In memory of our heroes who seved our country from the unholy rebellion of 1861-65." It was erected by A. R. Pierce Post No. 227, GAR. Lt. George Strong of Co. E, 2nd lows Infantry is buried hero. He was the first Jefferson Country memorial dedicated to all veterans. Glasgow is a very small lown that lies just south of Country Road G46 in the SE part of the Country. The cemetery is SW of form. The photo of the monument was taken 12/18/07 - the photo of the bell lower was taken 8/5/10.



