>This form may be photocopied.<

©2007-2015 Sons of Union Veterans of the Civil War, a Corporation

NATIONAL ORGANIZATION SONS OF UNION VETERANS OF THE CIVIL WAR CIVIL WAR MEMORIAL ASSESSMENT FORM

Type of Memorial (check all applicable)
Affiliation GARMOLLUSSUVCWWRCASUVCWLGARDUVCWOther
If known, record name and number of post, camp, corps, auxiliary, tent, circle or appropriate information of other groups: The fands for this monument were raised from soldiers and Public in Iowa - there is no record that groups above were derectly Original Dedication Date 1876 Please consult any/all newspaper archives for a local paper's article that would have information on the first dedication ceremony and/or other facts on the memorial. Please submit a copy of your findings
Location The Memorial is currently located at: Street/Road address or site location Wood land Cemetery Join Woodland Avenue GPS Coordinates 41.590366 - 93.649316 City/Village &/or Township Des Mornes County Polk State Fowa Zip Code 50318
The front of the Memorial faces: North South East West
Government Body, Agency, or Individual Owner Name
Is Memorial on the National Register of Historic PlacesYesVNo ID # if known
For Monuments with/without sculpture: Physical Details Material of Monument or base under a Sculpture or Cannon =Stone Concrete MetalOther If known, name specific material (color of granite, marble, etc.) granite. Material of the Sculpture Stone Concrete Metal Other Is it hollow or solid? If known, name specific material (color of granite, marble, etc.)

For Historic Marker or Plaque:
For Cannons with/without monument: 2 12 Rounds Confedente la suitzers
For Cannons with/without monument: 2 12 pounder confederate howitzers Material of Cannon = Bronze Iron Type of Cannon (if known)
Material of Cannon = Bronze Iron Type of Cannon (if known) Pifled VES (NO
Markings: Muzzle
Left Trunion Right Trunion Is inert ammunition a part of the Memorial? YesNo
Is inert ammunition a part of the Memorial? YesNo
[For camp/department monuments officer's use: Cannon on list of known ordnance]YesNo
For Other Memorials: (flag pole, G.A.R. buildings, stained glass windows, etc.)
What best describes the memorial
Materials of the Memorial
Complete for All Memorials Approximate Dimensions (indicate unit of measure) - taken from tallest / widest points
25 feet Height 64 inches Width Depth or Diameter
x64 at bane
For Memorials with multiple Sculptures, please record this information on a separate sheet of paper for each statue (service, pose, etc) and attach to this form. Please describe the "pose" of each statue and any weapons/implements involved (in case your photos become separated from this form). Thank you!
Markings/Inscriptions (on stone-work / metal-work of monument, base, sculpture)
Maker or Fabricator mark / name? If so, give name & location found
Please attach legible photographs of all text &/or Record the text in the space below. Please use the addendum – narrative sheet if necessary.
See photo for inscriptions on 4 sides
Also see photo for notes about 3 commons.

Environmental Setting (The general vicinity and immediate locale surrounding a memorial can play a major role in its overall condition.)
Type of Location ∠ Cemetery
General Vicinity Rural (low population, open land) Suburban (residential, near city) Town Urban / Metropolitan
Immediate Locale (check as many as may apply) IndustrialCommercialStreet/Roadside within 20 feetTree Covered (overhanging branches) Protected from the elements (canopy or enclosure, indoors)Protected from the public (fence or other barrier) Any other significant environmental factor
[To detail the condition of a monument used the addendum form for Monument's Condition]
In addition to your on-site survey, any additional information you can provide on the described Memorial will be welcomed Please label each account with its source (author, title, publisher, date, pages). Topics include any reference to the points listed on this questionnaire, plus any previous conservation treatments - or efforts to raise money for treatment. Addendums attached to this electronic file are the <i>Monument's Condition</i> and the <i>Narrative</i> forms. Only the <i>Monument's Condition</i> form is required if you are requesting grant money using form CWM-62 SUVCW Memorial Grant Application Form and Instructions. Thank you.
Inspector Identification Date of On-site Survey Oct 17 2016 Your Name Tom Gaard
Stat gaard to aut com
Are you a member of the Allied Orders of the G.A.R.? If so, which one? 5000 Grenville Dodge Camp #75
Please send this completed form to: Walt Busch, PDC, Chair 1240 Konert Valley Dr. Fenton, MO 63026

Thank you for your help, and attention to detail.


Sons of Union Veterans of the Civil War - Civil War Memorials Committee.


Department of Iowa - Civil War Monuments Polk County - Des Moines


General Nathaniel Baker Monument and Cannons in Woodland

General Baker served as Iowa's Adjutant General during and after the Civil War. He had a major role in raising 57 regiments during the war. He was considered a friend and supporter of veterans after the war. When he died in 1876, veterans raised funds for an impressive monument in Woodland cemetery. The location is in the western portion of the cemetery. This granite obelisk is about 25 feet high. The monument photos were taken 9/21/07.

Originally there were four cannons surrounding the Baker Monument. One of these has been loaned to the Gold Star Museum, a military museum, at Camp Dodge in Johnston, Iowa. The one at the Museum and the two in first photo are 12 pounder Confederate bronze howitzers cast at Quinby & Robinson of Memphis. The last one shown is a 6 pounder bronze field gun, M1841 from Cyrus Alger & Co. in 1854. The cannon photos were taken 5/25/08.











two
two
connents
are idential
confederate
convens
by Quinby
+ Robinson,
Memphis,
Tennto warkings
ho warkings



this own stamped 51 on breach and - wo other wants ng faces south

Grounder bronge field gun M184 Cyrus Nger + Co-NS83 on Nebt trumon 1854 CA + Co. NUS" on top NW fores

