Ireton

NATIONAL ORGANIZATION SONS OF UNION VETERANS OF THE CIVIL WAR CIVIL WAR MEMORIAL ASSESSMENT FORM

Type of Mem	iorial (check al	l applicable)			
Monument	with Sculpture	without Sculpture	with Canno	on standalone Can	non
Historical Ma	rkerPlaque	Other (flag pole,	G.A.R. buildings,	stained glass windows, e	tc.)
Affiliation					
	MOLLUS	SUVCW	WRC	ASUVCW	
LGAR	DUVCW	SUVCW Other			
It known, record name	e and number of post, co	amp, corps, auxiliary, tent,	circle or appropriate in	nformation of other groups:	
, ,	auntz Post	+ 4215			
-	ranie 103				
		3. 1616			
Original Dedical	ion Date /Vay	30, 1917 Please	consult any/all news	paper archives for a local paper	r's article
	of the paper & date of p	ation ceremony and/or othe	r facts on the memor	al. Please submit a copy of yo	ur findings
With full identification	the paper a date of pr	alle and P	istorial i	u formation	
Location	see armen	ation ceremony and/or other other bublication. Thank you.	2.7		
Ctroot/Dood od	dress or site leasting	al. Pla	+ H	cemetery	
Street/Road add	ress or site location	on per lie	asani	Gemerary	-1100
cagre Au-	enue + 7wTu	(3/- GPS C	oordinates 42.	967900 - 96.31.	5483
City/Village &/o	r Township Iv	reton	_		
County Sio	ux	State	Towa	Zip Code _51 0	27
The front of the	Memorial faces: _	North _ South	East W	est	
		7 W 10 50E			
Government B	ody, Agency, or I	ndividual Owner			
NameC; +c	1 of Freton	^			
Dept./Div	City Clerk	,			
Street Address	50'2 4th	5+-			
City _ Ire	ton	State _	Tous	Zip Code	27_
Contact Person	Carol List	Teleph	one (7/2) 27	8-2112 ext	
Is Memorial on	the National Regis	ster of Historic Places	Yes N	o ID # if known	
For Monument	s with/without sc	ulnturo			
		uipture.			
Physical Detai	ent or base under a S	culpture or Cannon = L	Stone Concret	te Metal Other	
	ecific material (color of		_Stone Concret	- WetaiOther	
ii kilowii, liailie spi	some material (color of	grante, marble, etc.) _	rea grai		
Material of the Scu	ilpture Stone	Concrete Me	tal Other Is i	t hollow or solid?	
	ecific material (color of		h-120	envertitoresensissis	

FORM GWM #61		I	PAGE 2
For Historic Marker or Plaque:			
Material of Plaque or Historical Marker / Tablet =			
For Cannons with/without monument:			
Material of Cannon = Bronze Iron Type of Cannon (if known)	Diffed	VEQ	NO
Markings: Muzzie Base Ring/Breech			
Left Trunion Right Trunion Right Trunion No			
is inert ammunition a part of the Memorial? Yes No			
[For camp/department monuments officer's use: Cannon on list of known ordnance]	YesN	No	
For Other Memorials: (flag pole, G.A.R. buildings, stained glass windows, etc.	.)		
What best describes the memorial			
Materials of the Memorial			
Complete for All Memorials			
Complete for All Memorials			
Approximate Dimensions (indicate unit of measure) - taken from tallest / widest po			
	Diameter		
For Memorials with multiple Sculptures, please record this information on a separate sheet of paper and attach to this form. Please describe the "pose" of each statue and any weapons/implements in separated from this form). Thank you!	r for each statue volved (in case	e (service, po your photos t	se, etc) become
Markings/Inscriptions (on stone-work / metal-work of monument, base, sculpture)			
Maker or Fabricator mark / name? If so, give name & location found			
Please attach legible photographs of all text &/or Record the text in the space below. Please attach legible photographs of all text &/or Record the text in the space below.	ease use the a	ddendum –	
see photos. soldiers on 3 sides of monum	ent.		

Environmental Setting (The general vicinity and immediate locale surrounding a memorial can play a major role in its overall condition.)								
Type of Location Cemetery Park Plaza/Courtyard "Town Square" Post Office School Municipal Building State Capitol Courthouse College Campus Traffic Circle Library Other:								
General VicinityRural (low population, open land) Suburban (residential, near city) Town Urban / Metropolitan								
Immediate Locale (check as many as may apply) Industrial Commercial Street/Roadside within 20 feet Tree Covered (overhanging branches) Protected from the elements (canopy or enclosure, indoors) Protected from the public (fence or other barrier)								
Any other significant environmental factor	_							
[To detail the condition of a monument used the addendum form for Monument's Condition]	_							
Supplemental Background Information In addition to your on-site survey, any additional information you can provide on the described Memorial will be welcome Please label each account with its source (author, title, publisher, date, pages). Topics include any reference to the point listed on this questionnaire, plus any previous conservation treatments - or efforts to raise money for treatment. Addendums attached to this electronic file are the Monument's Condition and the Narrative forms. Only the Monument Condition form is required if you are requesting grant money using form CWM-62 SUVCW Memorial Grant Application Form and Instructions. Thank you. Inspector Identification Date of On-site Survey Aug 30 2016 Your Name Tom Gaard	ts t's							
i-Mail Gagndt@ gol.com	_							
Are you a member of the Allied Orders of the G.A.R.? If so, which one? SUVC W Grenville Dodge Camp #75	_							
Please send this completed form to: Walt Busch, PDC, Chair 1240 Konert Valley Dr. Fenton, MO 63026								

Thank you for your help, and attention to detail.

SONS OF UNION VETERANS OF THE CIVIL WAR - CIVIL WAR MEMORIALS COMMITTEE.

Department of Iowa - Civil War Monuments Sioux County - Ireton


Civil War Soldier

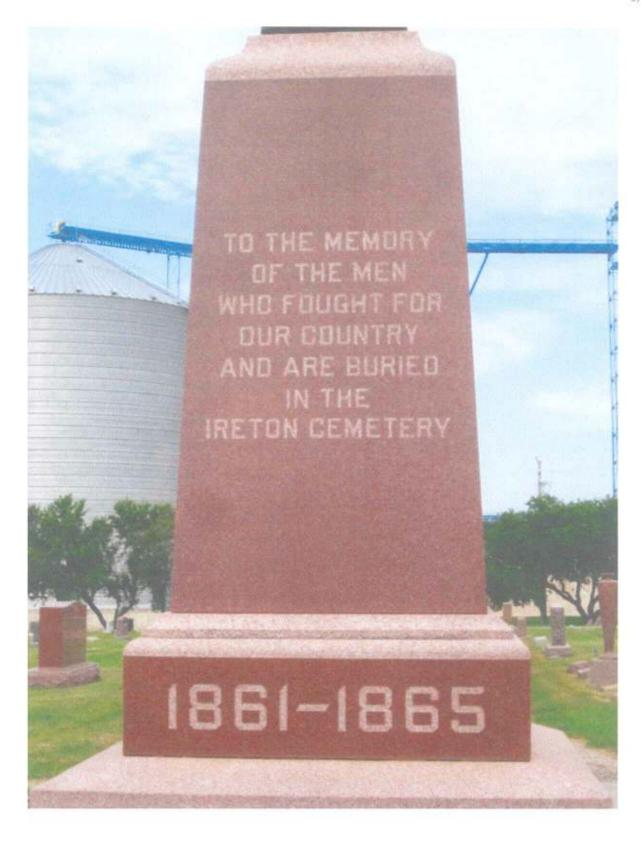
This monument in Pleasant Hill Cemetery in Ireton was erected by Launtz (or Lantz) Post 215 of the GAR in May of 1919 and dedicated on Memorial Day, May 30, 1919. It consists of a life-size bronze statue of a Civil War soldier atop a granite obelisk, centerpiece and then a larger base. Engraved on the obselisk is the following: To The Memory Of The Men Who Fought For Our Country And Are Buried In The Ireton Cemetery. On the centerpiece is engraved: 1861-1865. Facing the monument, the right side is engraved with the names of Civil War soldiers who were buried in the cemetery as of 1919. The left side is engraved with the names of World War Heros - these are men from the Ireton Community who died in service in World War I. The back of the monument is engraved with the names of the committee who spearheaded the monument - the 3 remaining members of the GAR post who had not died prior to the dedication of the monument. In recent years, the American Legion updated a bronze plaque to the rear side of the monument with the names of Ireton servicemen and women who died in Worrld War II, Korea and Vietnam.

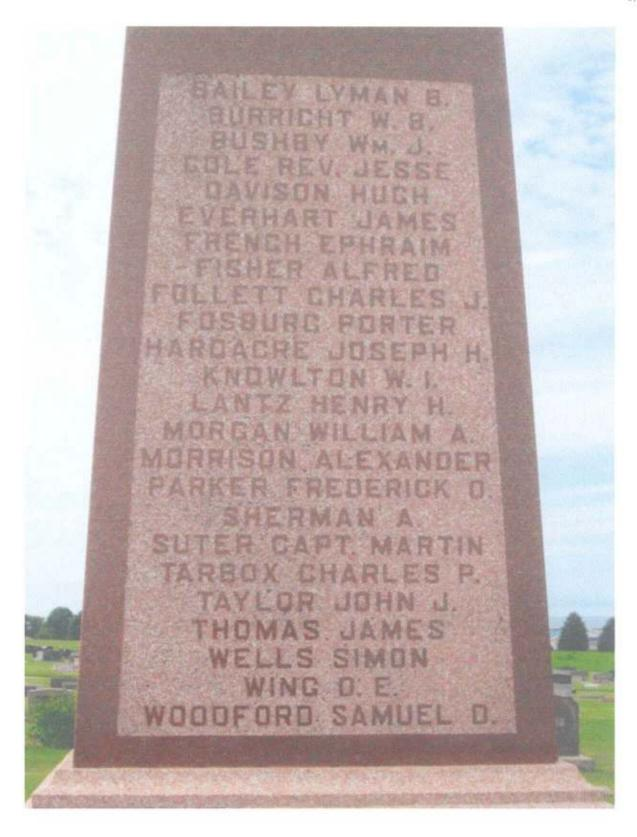
Planning for the monument began prior to World War I. In 1917, after "lobbying" by the Ireton and Hawarden GAR posts, the Sioux County Board of Supervisors instituted a 1/2 mill levy for a "Soldiers Monument Fund" as permitted by Section 430 of the 1915 Supplement to the Code of Iowa. Later the Board distributed the funds by allocating \$100 per Civil War or Spanish-American War soldier buried in each cemetery seeking to build a monument or memorial chapel. Funds were provided to Ireton, Hawarden, Rock Valley, Boyden and Hull. Ireton received \$2400 for the soldiers buried there and raised the remaining cost of the monument by subscription. The Ireton GAR committee visited the cemetery in LeMars, Plymouth County while planning the monument and there is a great deal of similarity between the two monuments.

The monument serves as the centerpiece of the cemetery and is the focus of the community's Memorial Day services. The cemetery is located on the southeast corner of Ireton at Eagle Avenue and 470th Street. From the north, take County Road K30 to the cemetery.

This interesting information was provided by the Ireton Area Historical Society. The first photo was taken on May 28, 2009 - the others August 30, 2016.







Those Who Died In Service KOREA VIETNAM L. M. BLACK JOHN C. EMERY FRED FRANKE COMMITTEE

