FORM CWM #61 Page 1

### NATIONAL ORGANIZATION SONS OF UNION VETERANS OF THE CIVIL WAR CIVIL WAR MEMORIAL ASSESSMENT FORM

Monument with Sculpture without Sculpture with Cannon standalone Ca	innon
✓ Historical MarkerPlaque Other ( flag pole, G.A.R. buildings, stained glass windows,	etc.)
Affiliation	
GAR MOLLUS SUVCW WRC ASUVCW	
LGARDUVCWOther	
If known, record name and number of post, camp, corps, auxiliary, tent, circle or appropriate information of other groups:	
Community sponsored artwork	
Original Dedication Date Fall 2018 Please consult any/all newspaper archives for a local pa	per's article
that would have information on the <i>first</i> dedication ceremony and/or other facts on the memorial. Please submit a copy of y	our findings
with full identification of the paper & date of publication. Thank you.	
Location	
The Memorial is <i>currently</i> located at:	
Street/Road address or site location Parking Lot	
Main & 8th GPS Coordinates N43.13768 W93.37895	
City/Village &/or Township Clear Lake	
County Cerro Gordo State IA Zip Code 50428	
The front of the Memorial faces: North _ South East _ West	
Government Body, Agency, or Individual Owner	
Name City of Clear Lake	
Dept./Div.	
Street Address 15 N 6th St. P.O. Box 185	
City Clear Lake State IA Zip Code 50428	
City Clear Lake State IA Zip Code 50428  Contact Person Telephone (641 ) 357-5267 ext	
•	
Contact Person Telephone (641 ) 357-5267 ext	
· · · ·	
Contact Person Telephone (641 ) 357-5267 ext	
Contact Person Telephone (641 ) 357-5267 ext ext Is Memorial on the National Register of Historic Places Yes No ID # if known	
Contact Person Telephone (641 ) 357-5267 ext Is Memorial on the National Register of Historic Places Yes No ID # if known For Monuments with/without sculpture:	
Contact Person Telephone (641 ) 357-5267 ext Is Memorial on the National Register of Historic Places Yes No ID # if known For Monuments with/without sculpture:  Physical Details	
Contact Person Telephone (641 ) 357-5267 ext Is Memorial on the National Register of Historic Places Yes No ID # if known For Monuments with/without sculpture:  Physical Details  Material of Monument or base under a Sculpture or Cannon = Stone Concrete Metal Other	
Contact Person Telephone (641 ) 357-5267 ext Is Memorial on the National Register of Historic Places Yes No ID # if known For Monuments with/without sculpture:  Physical Details	

FORM CWM #61 Page 2

For Historic Marker or Plaque:				
Material of Plaque or Historical Marker / Tablet = 1) a big rock 2) Metal post with metal	text plaque	e atop		
For Cannons with/without monument:				
Material of Cannon = BronzeIron Type of Cannon (if known)		D:6		
Madiana Manda			YES	NO
Markings: Muzzle Base Ring/Breech_				
Left Trunion Right Trunion Right Trunion Right Trunion No				
is inert ammunition a part of the Memorial? Yes No				
[For camp/department monuments officer's use: Cannon on list of known ordnand	ce]	Yes	_No	
For Other Memorials: (flag pole, G.A.R. buildings, stained glass windo	ws, etc.	 .)		
Painted Art with Accompanying Informational Sign				
What best describes the memorial				
Materials of the Memorial				
Complete for All Memorials				
Approximate Dimensions (indicate unit of measure) - taken from tallest / v	widest po	oints		
See Below Page 4 Height See Below Width See Below Depth or		Diamete	er	
For Memorials with multiple Sculptures, please record this information on a separate shee and attach to this form. Please describe the "pose" of each statue and any weapons/imple separated from this form). Thank you!				
Markings/Inscriptions (on stone-work / metal-work of monument, base, scu	ulpture)			
Maker or Fabricator mark / name? If so, give name & location found				
Please attach legible photographs of all text &/or Record the text in the space bel narrative sheet if necessary.	low. Ple	ease use the	addendum -	_
SEE PICTURES				

FORM CWM #61 Page 3

Environmental Setting (The general vicinity and immediate locale surrounding a memorial can play a major role in its overall condition.)
Type of Location  Cemetery
General Vicinity Rural (low population, open land) Suburban (residential, near city) Town Urban / Metropolitan
Immediate Locale (check as many as may apply)  Industrialv_ Commercialv_ Street/Roadside within 20 feet _v_ Tree Covered (overhanging branches)  Protected from the elements (canopy or enclosure, indoors) Protected from the public (fence or other barrier)
Any other significant environmental factor
[To detail the condition of a monument used the addendum form for Monument's Condition]
Please label each account with its source (author, title, publisher, date, pages). Topics include any reference to the points listed on this questionnaire, plus any previous conservation treatments - or efforts to raise money for treatment.  Addendums attached to this electronic file are the <i>Monument's Condition</i> and the <i>Narrative</i> forms. Only the <i>Monument' Condition</i> form is required if you are requesting grant money using form CWM-62 SUVCW Memorial Grant Application Form and Instructions.
Thank you.
Inspector Identification Date of On-site Survey 4 October 2021  Your Name Walt Busch
Address
City State Zip Code Telephone ( ) E-Mail
Are you a member of the Allied Orders of the G.A.R.? If so, which one?  US Grant Camp 68 MO SUVCW
Please send this completed form to:  Walt Busch, PDC, Chair  1240 Konert Valley Dr.  Fenton, MO 63026

Thank you for your help, and attention to detail.

Sons of Union Veterans of the Civil War - Civil War Memorials Committee.

FORM CWM #61 ADDENDUM 2 PAGE\_\_\_OF \_\_\_

### SONS OF UNION VETERANS OF THE CIVIL WAR CIVIL WAR MEMORIAL ASSESSMENT FORM ADDENDUM – NARRATIVE

[Generally used to record the text of monuments, but may be used for any other useful information, such as if the monument has been moved or if you have information about the day of dedication. May repeat use of page as often as necessary.]

The Memorial is <i>currently</i> located at:			
Street/Road address or site location Freedom R	ock Park 8th & Main		
	_GPS Coordinates	N43.13768 W93.37895	
City/Village and/or Township Clear Lake			
County Cerro Gordo	State_ <u>IA</u>	Zip Code _50428	

### **TEXT**

The Cerro Gordo Country Freedom rock is located at the corner of Main and 8th Streets. Completed in fall 2018, the 16-ton Freedom Rock pays tribute to

Captain Henry Irving Smith, who was the only soldier from Cerro Gordo County to earn the Congressional Medal of Honor. The Civil War hero was awarded the high honor in 1865.


The rock was painted by artist, Iowa native Ray Michael Sorensen II, better known as "Bubba". The work is one of more than 70 rocks planned in each of Iowa's 99 counties.


Plaque (Informational Marker) size is 3 1/2' high by 18" wide by 12" deep

16 ton rock is about 5' high by 20 feet long by 4 feet deep

Inspector's Name Walter Busch

N43\*8'15.17" W93\*22'44.64" Main Ave & No 8th, Clear Lake IA 50428
















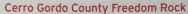






### see & do / landmarks





### 8th Street & Main Avenue

Clear Lake is home to the Cerro Gordo County Freedom Rock, located at the corner of Main Avenue and 8th Street. The Freedom Rock movement was launched in 2013 by artist Ray "Bubba" Sorensen. As a 19-year-old Sorensen was so moved by the Academy Award winning film "Saving Private Ryan," that he painted a rock outside of his hometown of Menlo, lowa. His mural was defaced with graffiti, but veterans had so appreciated the work they asked him to repaint it. He agreed to paint a different scene on the rock and has continued to do so each May for the past 20-plus years as his own personal gift to veterans. He now has a goal to paint Freedom Rocks in all 99 lowa counties. Nearly 80 rocks have been completed to date and he is expanding his work to other states. The flag is always a primary feature of each Freedom Rock, representing all veterans, a well as all Americans. An eagle is another standard piece of each rock.

The Cerro Gordo County Freedom Rock depicts the service of Henry Irving Smith, the first man to enlist from Cerro Gordo County for the Civil War. Smith was awarded the Civil War Congressional Medal of Honor after saving one of his soldiers who was swept away by the floodwaters of the confederate-controlled Black River North Carolina.

Paint used on a portion of the local Freedom Rock also contains veterans' ashes. The landscaped area includes benches and historical information.



### The Island

In 1971, Mrs. Esther Woodford Ashland donated "the Island," located about 250-feet off the south shore of Lake, to the State of Iowa. The Island had been in the Woodford family since 1897. In early days, the 29 acceptable island featured one of the first strictly resort hotels, built in 1870 and known as The Island House. Another building contained a bowling alley and billiard hall. Fire destroyed the hotel, the only commercial venture to be on the property. The deed presented to the State of Iowa stated the Island must be maintained in it natural state. Visitors may explore.



## see & do / histo







### **Historical Markers**

## Clear Lake City Park, downtown

edge of City Park. A granite stone was placed in memory of Lt. Tom Howard, who died in the Battle of Pleasa The story of Clear Lake soldiers who served during the Civil War is told through a unique display at the west among the professional musicians who came to Clear Lake to play summer concerts starting in 1904. Kopecky Kopecky was a local music teacher and the director of the Clear Lake Municipal Band for 28 years. He was stories from the battle. In the center of the park, wayside signs in the gazebo celebrate musical history. John Hill in Louisiana on April 9, 1864, and the G.A.R. Post of Clear Lake who served during the Civil War. Local Lake Drum and Bugle Corps— at the time considered to be the youngest such group in the nation. is credited with starting the North Iowa Band Festival in 1932. He also organized, directed and nurtured a Clear high school students worked with a leading scholar on the Battle of Pleasant Hill to present and share local

# Clear Lake Public Library History Room

### 112 N. 4th Street

are appreciated to ensure staffing. 641-357-6133 or clplib@cltel.net for history room hours. Requests for appointments at least one day in advance collection contains many documents and photos that record Clear Lake's unique past. Contact the library at If you are curious about Clear Lake History, visit the Clear Lake Public Library's History Room. The history

### Veteran's Memorial

of the post with black marble to display the names of local veterans, both living and deceased. The dream was outside the post will continue and more names will be added. realized two years later and now more than 500 names appear on the walls. In 2021, work on the courtyard outside the Post. Membership unanimously supported the idea of facing two blank brick walls on the exterior In May 2017 Clear Lake V.F.W. Post 4868 members decided to raise funds and create a memorial for veterans