>This form may be photocopied.<

NATIONAL ORGANIZATION SONS OF UNION VETERANS OF THE CIVIL WAR CIVIL WAR MEMORIAL ASSESSMENT FORM

Type of Memorial (check all applicable)
Monument with Sculpture without Sculpture with Cannon standalone Cannon
Historical Marker Plaque Other (flag pole, G.A.R. buildings, stained glass windows, etc.)
Affiliation
GARMOLLUSSUVCWWRCASUVCWOther
LGAR DUVCW Other
If known, record name and number of post, camp, corps, auxiliary, tent, circle or appropriate information of other groups:
GAR Post No 236 - Fort Donalson Post
Original Delication Data May 2 a 1800
Original Dedication Date May 30, 1900 Please consult any/all newspaper archives for a local paper's article
that would have information on the <i>first</i> dedication ceremony and/or other facts on the memorial. Please submit a copy of your findings with full identification of the paper & date of publication. Thank you.
with full identification of the paper & date of publication. Thank you.
Location
The Memorial is <i>currently</i> located at:
Street/Road address or site location Oakdale Cemetery - tollow 15th St.
north to Cemetery GPS Coordinates 142.521866 -94.179583
City/Village &/or Township Fort Doda Q
Street/Road address or site location Oak dale Cemetery - follow 15th 5t. north to Cemetery GPS Coordinates 42.521866 -94.179583 City/Village &/or Township Fort Dodg O County Webston State Towa Zip Code 50501
200 200 3-00 200 3-00 Elip code 3-00
The front of the Memorial faces: North South East West
The front of the Memorial faces North South _ East West
Government Body, Agency, or Individual Owner
Name City of Fort Dodge
Dept./Div. Parts Recreation + Forestry
Street Address 617 Central Aug
Street Address 6/7 Central Ave City Fort Dodgo State Towa Zip Code Contact Person Telephone \$15) 576 - 7237 ext
Contact Person Telephone (L.C.) 576 – 72 37 ext
5/3 /
Is Memorial on the National Register of Historic PlacesYesVNo ID # if known
Is internollal on the National Negister of Historic Flaces res No ib # il known
For Monuments with/without sculpture:
Physical Details
Material of Monument or base under a Sculpture or Cannon =StoneConcrete MetalOther
If known, name specific material (color of granite, marble, etc.)
Material of the SculptureStone Concrete MetalOther Is it hollow or solid?Stone If known, name specific material (color of granite, marble, etc.)
If known, name specific material (color of granite, marble, etc.)

©2007-2015 Sons of Union Veterans of the Civil War, a Corporation

FORM CWM #61	2
For Historic Marker or Plaque:	
Material of Plaque or Historical Marker / Tablet =	
For Cannons with/without monument:	
Material of Cannon = BronzeIron Type of Cannon (if known)	_
Markings: MuzzleBase Ring/Breech	
[For camp/department monuments officer's use: Cannon on list of known ordnance] YesNo	
For Other Memorials: (flag pole, G.A.R. buildings, stained glass windows, etc.)	
What best describes the memorial Materials of the Memorial	
Complete for All Memorials Approximate Dimensions (indicate unit of measure) - taken from tallest / widest points	
For Memorials with multiple Sculptures, please record this information on a separate sheet of paper for each statue (service, pose, and attach to this form. Please describe the "pose" of each statue and any weapons/implements involved (in case your photos beconseparated from this form). Thank you!	
Markings/Inscriptions (on stone-work / metal-work of monument, base, sculpture)	
Maker or Fabricator mark / name? If so, give name & location found	
Please attach legible photographs of all text &/or Record the text in the space below. Please use the addendum – narrative sheet if necessary.	
See attached also note there is a near-by flag pole dedicated by the	
WRC and Amer. Legion Auxilory in 1947.	

Environmental Setting (The general vicinity and immediate locale surrounding a memorial can play a major role in its overall condition.)
Type of Location Cemetery Park Plaza/Courtyard "Town Square" Post Office School Municipal Building State Capitol Courthouse College Campus Traffic Circle Library Other:
General Vicinity Rural (low population, open land) Suburban (residential, near city) Town Town Urban / Metropolitan
Immediate Locale (check as many as may apply) Industrial Commercial Street/Roadside within 20 feet Tree Covered (overhanging branches) Protected from the elements (canopy or enclosure, indoors) Protected from the public (fence or other barrier) Any other significant environmental factor
[To detail the condition of a monument used the addendum form for Monument's Condition]
Supplemental Background Information In addition to your on-site survey, any additional information you can provide on the described Memorial will be welcomed Please label each account with its source (author, title, publisher, date, pages). Topics include any reference to the points listed on this questionnaire, plus any previous conservation treatments - or efforts to raise money for treatment. Addendums attached to this electronic file are the Monument's Condition and the Narrative forms. Only the Monument's Condition form is required if you are requesting grant money using form CWM-62 SUVCW Memorial Grant Application Form and Instructions. Thank you.
Inspector Identification Date of On-site Survey 9-16-19 Your Name Tom Gaard Address 16541 Valley view Land City Clive State IA Zip Code 50325
Are you a member of the Allied Orders of the G.A.R.? If so, which one? Successful Designes Towa Please send this completed form to: Walt Busch, PDC, Chair 1240 Konert Valley Dr.
Fenton, MO 63026

Thank you for your help, and attention to detail.

Sons of Union Veterans of the Civil War - Civil War Memorials Committee.


Department of Iowa - Civil War Monuments


Webster County - Fort Dodge

Soldier Monument


This soldier monument is in Oakdale Cemetery. The inscription reads, "Erected in Memory of Unknown Soldiers of the Union Army." It was dedicated May 30, 1900 by Fort Donelson Post No. 23 and citizens of Webster County. It is about 15 feet tall. The monument has orange colored lichen growing on the surface. At the base of the nearby flagpole are emblems from the Legion and WRC and the date of the flagpole dedication of 1947. Follow 15th Street north to the first cemetery entrance. Then follow the main road in the cemetery to the monument on the top of the hill. Photos taken 9/16/19.

The final photo was taken 4/20/12 at a re-dedication ceremony by members of the SUVCW.









PRINT THIS INFORMATION