NATIONAL ORGANIZATION

SONS OF UNION VETERANS OF THE CIVIL WAR

CIVIL WAR MEMORIAL ASSESSMENT FORM

PLEASE:

- Type or print, using a ball-point pen, when filling out this form. Legibility is critical.
- Do not guess at the information. An answer of, "Unknown," is more helpful.
- Include a photograph of each viewable side and label it with name & direction of view.

- Thank You.

Type of Memorial

Monument with Sculpture	Monument with Cannon	
Monument without Sculpture	X Historical Marker Plaque	

Affiliation

G.A.R. (Post Name & No)	M.O.L.L.U.S.	
W.R.C. (Corps Name & No)	Other Allied Order	
SUVCW (Camp Name & No)	(Please describe below)	
DUVCW (Tent Name & No)		
X Other: Civil War Roundtable of Kansas City			
Original Dedication Date circa 1975	Please consult any/all newspaper archives for a		
least new sub-outiests that we wild be us information on the first dedication	an a superson and for a the	an facto an the mean anial	

local paper's article that would have information on the *first* dedication ceremony and/or other facts on the memorial. Please submit a copy of your findings with full identification of the paper & date of publication. Thank you.

Location

The Memorial is <i>currently</i> located at: Street/Road address or site location	Loose Park. N39°02.067' W94°35.545'
City/Village Kansas City Townshi	
The front of the Memorial faces: $\underline{\times}$	North <u>×</u> South <u>East</u> West
Government Body, Agency, or Individual Name Civil War Roundtable of Kansas City Street Address P.O. Box 2602	Owner (of private cemetery that Memorial is located in) Dept./Div.
City Shawnee Mission	State KS Zip Code 66206
Contact Person	Telephone ()
If the Memorial has been moved, plea $\frac{N/a}{2}$	ase list former location(s)

Physical Details

Material of Monument or base under a Sculpture or Cannon = ___Stone ___ Concrete X Metal ___ Undetermined If known, name specific material (color of granite, marble, etc.) _____

Material of the Sculpture = StoneConcrete Metal Undetermined If known, name specific material (color of granite, marble, etc.) If the Sculpture is of metal, is it solid cast or "hollow?"
Material of Plaque or Historical Marker / Tablet = <u>Aluminum Casting</u>
Material of Cannon =BronzeIron - Consult known Ordnance Listing to confirm Markings on muzzle = Markings on Left Trunion Right Trunion Is inert ammunition a part of the Memorial? If so, describe
Approximate Dimensions (indicate unit of measure) - taken from tallest / widest points Monument or Base: Height6' Width4' Depth8" or Diameter Sculpture: Height Width Depth or Diameter
For Memorials with multiple Sculptures, please record this information on a separate sheet of paper for each statue and attach to this form. Please describe the "pose" of each statue and any weapons/implements involved (in case your photos become separated from this form). Thank you!
Markings/Inscriptions (on stone-work / metal-work of monument, base, sculpture) Maker or Fabricator mark / name? If so, give name & location found
The "Dedication Text" is formed: cut into material $_$ raised up from material face
Record the text (indicate any separation if on different sides) Please use additional sheet if necessary.
Environmental Setting
(The general vicinity and immediate locale surrounding a memorial can play a major role in its overall condition.) Type of Location
Cemetery X Park Plaza/Courtyard "Town Square" Post Office School Municipal Building State Capitol Other: Roadside Courthouse College Campus

General Vicinity

Rural (low population, open land)

Town

Suburban (residential, near city) × Urban / Metropolitan

Immediate Locale (check as many as may apply)

- Industrial Commercial
- × Street/Roadside within 20 feet Tree Covered (overhanging branches)
- Protected from the elements (canopy or enclosure, indoors)
- Protected from the public (fence or other barrier)
- Any other significant environmental factor

Condition Information

Structural Condition (check as many as may apply)

The following section applies to Monuments with Sculpture, and Monuments without Sculpture -

including the base for Monuments with Cannon. Instability in the sculpture and its base can be detected by a number of factors. Indicators may be obvious or subtle. Visually examine the sculpture and its base.

	Sculpture	Base
If hollow, is the internal support unstable/exposed? (look for signs of exterior rust)		
Any evidence of structural instability? (look for cracked joints, missing mortar or caulking or plant growth)		
Any broken or missing parts? (look for elements (i.e., sword, musket, hands, arms, etc missing due to vandalism, fluctuating weather conditions, etc.)		
Any cracks, splits, breaks or holes? (also look for signs of uneven stress & weakness in the material)		
Surface Appearance (check as many as may apply)		
	Sculpture	Base
Black crusting		
White crusting Etched, pitted, or otherwise corroded (on metal)		
Metallic staining (run-off from copper, iron, etc.)		
Organic growth (moss, algae, lichen or vines)		
Chalky or powdery stone		
Granular eroding of stone		
Spalling of stone (surface splitting off)		
Droppings (bird, animal, insect remains)		
Other (e.g., spray paint graffiti) - Please describe		
	· · · · · · · · · · · · · · · · · · ·	
Does water collect in recessed areas of the Memorial?	Yes <u>X</u> No	Unable to tell

> This form may be photocopied. <

Surface Coating

Does	there	appear	to	be	а	coating?	<u> </u>	Yes		No	Unable	to	determine
If known, identify type of coating.													
G	ilded _	X_Pain	ted		Va	arnished _	W	/axed		Unable	to determi	ne	
Is the	coating	in good	con	ditio	ı?	<u> </u>		No		Ui	nable to de	term	nine

Basic Surface Condition Assessment (check one)

In your opinion, what is the general appearance or condition of the Memorial? <u>X</u> Well maintained <u>X</u> Would benefit from treatment <u>In urgent need of treatment</u> Unable to determine **Overall Description**

Briefly describe the Memorial (affiliation / overall condition & any concern not already touched on) .

Supplemental Background Information

In addition to your on-site survey, any additional information you can provide on the described Memorial will be welcomed. Please label each account with its source (author, title, publisher, date, pages). Topics include any reference to the points listed on this questionnaire, plus any previous conservation treatments - or efforts to raise money for treatment. Thank you.

Inspector Identification

 Date of On-site Survey
 06/03/2010

 Your Name
 Walter E Busch
 US Grant 68

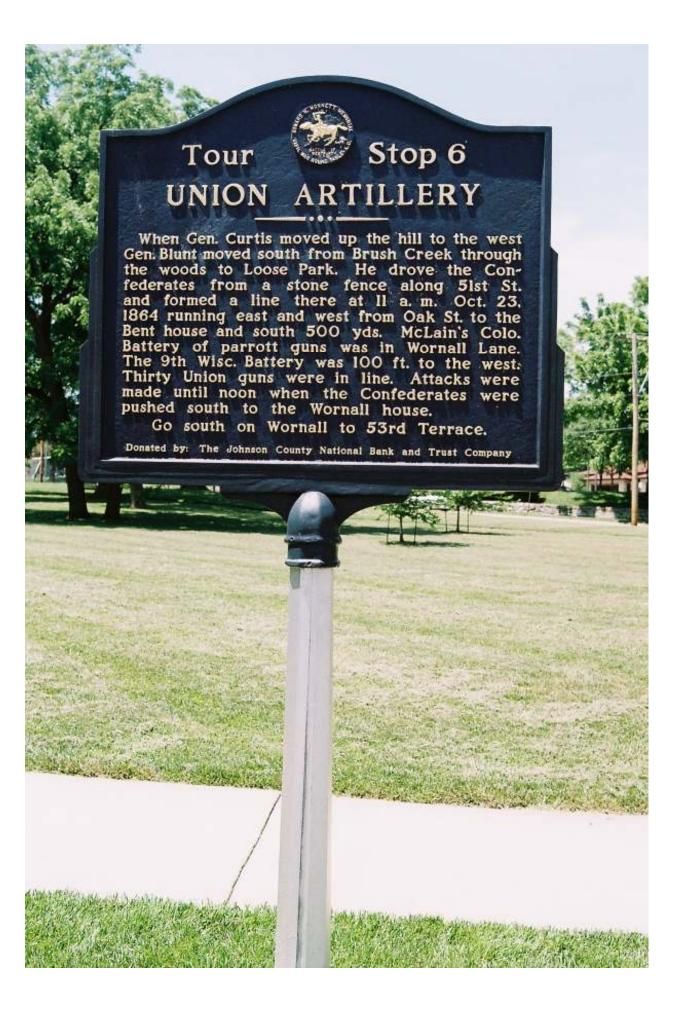
Please send this completed form to:


Kevin P. Tucker, PDC, Chair




Thank you for your help, and attention to detail.

SONS OF UNION VETERANS OF THE CIVIL WAR National Civil War Memorials Committee







[Logo Charging Cavalryman with raised saber. "Battle of Westport" "Howard N. Monnett Memorial - Civil War Round Table - K.C.]

Tour Stop 6

Union Artillery

When Gen. Curtis moved up the hill to the west Gen. Blunt moved south from Brush Creek through the woods to Loose Park. He drove the Confederates from a stone fence along 51st St. and formed a line there at 11 a.m. Oct. 23, 1864 running east and west from Oak St. to the Bent house and south 500 yards. McLain's Colo. Battery of parrott guns was in Wornall Lane. The 9th Wisc. Battery was 100 ft. to the west. Thirty Union guns were in line. Attacks were made until noon when the Confederates were pushed south to the Wornall house. Go south on Wornall to 53rd Terrace.

Donated by the Johnson County National Bank and Trust Company. [Back same as front]