PAGE 1 OF 4

NATIONAL ORGANIZATION

SONS OF UNION VETERANS OF THE CIVIL WAR

CIVIL WAR MEMORIAL ASSESSMENT FORM

PLEASE:

- Type or print, using a ball-point pen, when filling out this form. Legibility is critical.
- Do not guess at the information. An answer of, "Unknown," is more helpful.
- Include a photograph of each viewable side and label it with name & direction of view.

- Thank You.

Type of Memorial

| X Monument with Sculpture | Monument with Cannon |
|----------------------------|--------------------------|
| Monument without Sculpture | Historical Marker Plaque |

Affiliation

| X G.A.R. (Post Name & No. Thomas G. Wade Post No 54, Dept of Mo G.A. | M.O.L.L.U.S. |
|--|--------------------------------|
| W.R.C. (Corps Name & No | _) Other Allied Order |
| SUVCW (Camp Name & No | _) (Please describe below) |
| _ DUVCW (Tent Name & No |) |
| Other: | |
| Original Dedication Date most likely pre-1940 Please consult any | y/all newspaper archives for a |

local paper's article that would have information on the *first* dedication ceremony and/or other facts on the memorial. Please submit a copy of your findings with full identification of the paper & date of publication. Thank you.

Location

| | <i>currently</i> located at: ress or site location ^{N40.4728} | 30 W92.99939 Unionvil | le Cemetery, So 13th St. | |
|--------------------|---|--------------------------------|--------------------------------|--|
| | ville Township | Co | unty ^{Putnam} | |
| The front of the N | <i>I</i> lemorial faces: <u>×</u> North | South | East West | |
| - | Agency, or Individual Owner | (of private cemetery Dept./Div | r that Memorial is located in) | |
| Street Address | metery 16th & Garfield Street | | | |
| City Unionville | | State MO | Zip Code 63565 | |
| Contact Person | | Telephone (|) | |

If the Memorial has been moved, please list former location(s)...

Physical Details

Material of Monument or base under a Sculpture or Cannon = <u>X</u>Stone <u>Concrete</u> Metal <u>Undetermined</u> If known, name specific material (color of granite, marble, etc.) <u>Gray Granite</u>

| Material of the Sculpture = $\underline{\times}$ StoneConcreteM If known, name specific material (color of granite, marble, etc.) <u>Gray</u> If the Sculpture is of metal, is it solid cast or "hollow?" | |
|---|---------------------------------|
| Material of Plaque or Historical Marker / Tablet = | |
| Material of Cannon =BronzeIron - Consult known Or Markings on muzzle = | dnance Listing to confirm |
| Markings on muzzle = Markings on Left Trunion Right Trunio | n |
| Is inert ammunition a part of the Memorial? If so, desc | ribe |
| Approximate Dimensions (indicate unit of measure) - taken from the second se | ^{6 in} or Diameter |
| For Memorials with multiple Sculptures, please record this in sheet of paper for each statue and attach to this form. Pleas each statue and any weapons/implements involved (in cas separated from this form). Thank you! | se describe the "pose" of |
| Markings/Inscriptions (on stone-work / metal-work of mon Maker or Fabricator mark / name? If so, give name & location | |
| The "Dedication Text" is formed: $\underline{\times}$ cut into material $\underline{\times}$ rais | ed up from material face |
| Record the text (indicate any separation if on different sides) Please use [North Face] One Country and One Flag (with carving of flag on pole) | additional sheet if necessary. |
| Thos G Wade Post No 54, Dept of Mo. GAR [South Face] To the volunteer soldier of America This monument is respectfully ded | instad |
| | |
| | |
| Environmental Setting | |
| (The general vicinity and immediate locale surrounding a memorial can play a major $\pmb{Type}\ \pmb{of}\ \pmb{Location}$ | role in its overall condition.) |
| _×_CemeteryPark | _ Plaza/Courtyard |
| "Town Square" Post Office | School |
| Municipal Building State Capitol Courthouse College Campus | Other: |
| Courthouse College Campus Traffic Circle Library | <u> </u> |
| Lister J | |

General Vicinity

_ _ Suburban (residential, near city) _[×] Rural (low population, open land) Urban / Metropolitan Town

Immediate Locale (check as many as may apply)

- Industrial ____ Commercial
- X Street/Roadside within 20 feet ____ Tree Covered (overhanging branches)
- Protected from the elements (canopy or enclosure, indoors)
- Protected from the elements (canopy or enclosure, in Protected from the public (fence or other barrier) Any other significant environmental factor

Condition Information

Structural Condition (check as many as may apply)

The following section applies to Monuments with Sculpture, and Monuments without Sculpture -

including the base for Monuments with Cannon. Instability in the sculpture and its base can be detected by a number of factors. Indicators may be obvious or subtle. Visually examine the sculpture and its base.

| | Sculpture | Base |
|--|-----------|------|
| If hollow, is the internal support unstable/exposed? (look for signs of exterior rust) | | |
| Any evidence of structural instability? (look for cracked joints, missing mortar or caulking or plant growth) | | |
| Any broken or missing parts? (look for elements (i.e., sword, musket, hands, arms, etc missing due to vandalism, fluctuating weather conditions, etc.) | | |
| Any cracks, splits, breaks or holes? (also look for signs of uneven stress & weakness in the material) | | |
| Surface Appearance (check as many as may apply) | | _ |

| | Sculpture | Base |
|--|-----------|------|
| Black crusting | _×_ | _× |
| White crusting | | |
| Etched, pitted, or otherwise corroded (on metal) | | |
| Metallic staining (run-off from copper, iron, etc.) | | |
| Organic growth (moss, algae, lichen or vines) | | |
| | | — · |
| Chalky or powdery stone | | |
| Granular eroding of stone | | |
| Spalling of stone (surface splitting off) | | |
| Droppings (bird, animal, insect remains) | | |
| Other (e.g., spray paint graffiti) - Please describe | | |
| | | |
| | | |

Does water collect in recessed areas of the Memorial? Yes \times No Unable to tell

Surface Coating

| Does | there | appear | to | be | а | coating? | | Yes | No | | Unable | to | determine |
|---------|---------|-----------|-----|-------|------|------------|---|-------|----------|-------|------------|-----|-----------|
| If know | wn, ide | ntify typ | e o | f coa | atin | g. | | | | | | | |
| G | ilded _ | Pain | ted | | Va | arnished _ | W | /axed | Unab | le to | determi | ne | |
| Is the | coating | in aood | con | ditio | n? | Yes | | No | | Unal | ble to det | erm | line |

Basic Surface Condition Assessment (check one)

In your opinion, what is the general appearance or condition of the Memorial?

Well maintained X Would benefit from treatment In urgent need of treatment Unable to determine **Overall Description**

Overall Description

Briefly describe the Memorial (affiliation / overall condition & any concern not already touched on) . $\ensuremath{\mathsf{N/A}}$

Supplemental Background Information

In addition to your on-site survey, any additional information you can provide on the described Memorial will be welcomed. Please label each account with its source (author, title, publisher, date, pages). Topics include any reference to the points listed on this questionnaire, plus any previous conservation treatments - or efforts to raise money for treatment. Thank you.

Inspector Identification

 Date of On-site Survey
 7/20/2011


 Your Name
 Walt Busch
 US Grant Camp 68


Please send this completed form to:


Bruce B. Butgereit, PDC, Chair


Thank you for your help, and attention to detail.

SONS OF UNION VETERANS OF THE CIVIL WAR National Civil War Memorials Committee



















>Sd<