DI FACE.

### NATIONAL ORGANIZATION

# SONS OF UNION VETERANS OF THE CIVIL WAR

# CIVIL WAR MEMORIAL ASSESSMENT FORM

<ul> <li>Type or print, using a ball-point pen, wher</li> <li>Do not guess at the information. An answ</li> <li>Include a photograph of each viewable side a</li> </ul>	er of, "Unknown," is n	nore helpful.
		- Thank You.
Type of Memorial		
<u>X</u> Monument with Sculpture	Monument with	Cannon
Monument without Sculpture	Historical Mark	er Plaque
Affiliation		
XG.A.R. (Post Name & No. Post 202	. )	M.O.L.L.U.S.
XW.R.C. (Corps Name & No		Other Allied Order
SUVCW (Camp Name & No	)	
DUVCW (Tent Name & No		· }
Other:		
Location The Memorial is currently located at: Rome Street/Road address or site location 32mile City/Village Romes Township B	eo Cemetert Road, sec 34 Vuce County	Macomb
The front of the Memorial faces: North	_	
Government Body, Agency, or Individual Owner ( Name CIH SF ROMEO	of private cemetery that Mo	
Street Address 121 W St Clair		
City Romeo	State ML Zip C	ode <u>48065</u>
Contact Person City Clerk	_ Telephone(810 )	<i>152-3565</i>
If the Memorial has been moved, please list fo	ormer location(s)	
Physical Details  Material of Monument or base under a Sculpture or Cannon If known, name specific material (color of granite,		Metal Undetermined

Material of the Sculpture = _	Stone Concrete	Metal Undetermined
If known, name specific material If the Sculpture is of metal, is	· · · · · · · · · · · · · · · · · · ·	hollow
Material of Plaque or Historic	cal Marker / Tablet =\$	ame
Material of Cannon =Bro Markings on muzzle =		
Markings on muzzle = Markings on Left Trunion	Right Tru	ınion
Is inert ammunition a part of	the Memorial? If so, do	escribe
Approximate Dimensions (i Monument or Base: Height _ Sculpture: Height _	indicate unit of measure) - tak  162" Width 12" Depth  12" Width 36" Depth	en from tallest / widest points  72° or Diameter  36° or Diameter
For Memorials with multiple sheet of paper for each statue and any weap separated from this form). The	ue and attach to this form. Foons/implements involved (in	Please describe the "pose" of
Markings/Inscriptions (on s Maker or Fabricator mark / na		
The "Dedication Text" is for face	med: cut into material	raised up from material
Record the text (indicate any separate See A Hach ment	ation if on different sides) Please	use additional sheet if necessary.
Environmental Setting (The general vicinity and immediate loc	cale surrounding a memorial can play a	maior role in its overall condition.)
	,	,
Type of Location _X_ Cemetery	Park	Plaza/Courtyard
"Town Square"	Post Office	School
Municipal Building	State Capitol	Other:
Courthouse	College Campus	
Traffic Circle	Library	

General Vicinity					
Rural (low population, open land)	Suburban (residential,	near city)			
X Town	Urban / Metropolitan				
Immediate Locale (check as many as may app	oly)				
Industrial	Commercial				
	X Street/Roadside within 20 feet Tree Covered (overhanging branches				
Protected from the elements (canopy or en					
Protected from the public (fence or other ba	•				
Any other significant environmental factor _	<u> </u>	<del></del>			
On addition Information					
Condition Information	•				
Structural Condition (check as many as may	apply)				
The following section applies to Monuments with Sculptu	ire, and Monuments without Scu				
the base for Monuments with Cannon. Instability in the					
number of factors. Indicators may be obvious or subtle.	Visually examine the sculpture ai	nd its base.			
	Sculpture	Base			
If hollow, is the internal support unstable/exposed?	N				
(look for signs of exterior rust)  Any evidence of structural instability?	<u>N</u>				
(look for cracked joints, missing mortar or caulking or plant					
Any broken or missing parts?					
(look for elements (i.e., sword, musket, hands, arms, etc					
due to vandalism, fluctuating weather conditions, etc.) Any cracks, splits, breaks or holes?	Cement A	¥			
(also look for signs of uneven stress & weakness in the ma	terial)				
Surface Appearance (check as many as may	apply)				
	Sculpture	Base			
Black crusting	<u>~~</u>	<u>,                                      </u>			
White crusting		<del></del>			
Etched, pitted, or otherwise corroded (on metal	) <u>"                                   </u>				
Metallic staining (run-off from copper, iron, etc.)	) <u>N</u>				
Organic growth (moss, algae, lichen or vines)	<u>~</u>	<del></del>			
Chalky or powdery stone	<u>N</u>				
Granular eroding of stone					
Spalling of stone (surface splitting off)	<u>~~</u>				
Droppings (bird, animal, insect remains)	<u> </u>				
Other (e.g., spray paint graffiti) - Please descri	be				
		<del>-</del>			
Does water collect in recessed areas of the Memoria	al? Yes _ <b>//</b> No	Unable to tell			

Surface Coating  Does there appear to be a coating? Yes  If known, identify type of coating.	Y No Unable to determine
Gilded Painted Varnished	Waxed Unable to determine
Is the coating in good condition? X Yes	No Unable to determine
Basic Surface Condition Assessment (checon your opinion, what is the general appearance well maintained would benefit from treatment	e or condition of the Memorial?
Overall Description	•
Briefly describe the Memorial (affiliation / overall conditions)	on & any concern not already touched on) .
Supplemental Background Information	<u>on</u>
In addition to your on-site survey, any additional	
Memorial will be welcomed. Please label each ac	
date, pages). Topics include any reference to the	
previous conservation treatments - or efforts to rais	se money for treatment. Thank you.
Inspector Identification	
Date of On-site Survey 8 SEP 2001	
Vous Name not a n n	78.446
Your Name Richard E. Danes	City Dearborn
Address         2612 Burns           State         MI         Zip Code         48124-3204         T	City Dearborn
State Zip Code 1	elephone
SUVCW Camp 427 Senior Vice Command	der

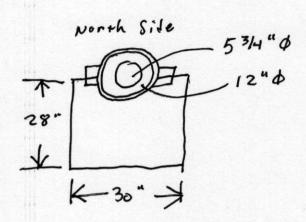
Please send this completed form to:

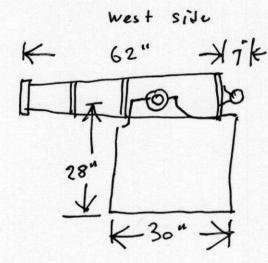
Douglas R. Armstrong
Civil War Memorials Officer
Department of Michigan - S.U.V.C.W.
236 E Frederick Ave.
Lansing, MI. 48906-3226

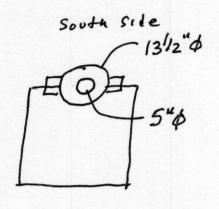
Thank you for your help, and attention to detail.

SONS OF UNION VETERANS OF THE CIVIL WAR National Civil War Memorials Committee

# Romeo Cemetery Cannon







Top of barrel Inscribed
"N° 35"

East side of base inscribed

"These guns were used in War of the Rebellion 1861 to 1865. They were presented to the GAR and WRC of Romeo by the U.S. Government."

## **COMPENDIUM**

**OF** 

# DONATED OBSOLETE ORDNANCE

#### **SOURCES:**

Chief of Ordnance Reports

House & Senate Reports

CIS U.S. Serial Set Indices

Registers of Naval Guns

Statutes at Large

Register of Inspections of Cannon

Field Artillery Weapons of the Civil War

Artillery and Ammunition of the Civil War

various commemorative booklets and pamphlets

antique postcards

compiler's files

Compiled by Wayne E. Stark

Research assistance by Edwin Olmstead & Don Lutz

Last apdate: 20 March 1998

CODE	+	CITY	DONEE	CANNON	YEAR
[A]		Petosky - Emmet	DPW garage on Rose St.	Parrott rifle unearthed 1996	1996
• À		Petosky * ``	GAR 170 (Greenwood Cemetery)	1 4.2-in Parrott rifle	1897
A		Petosky - ``	city (County Bldg & city garg)	2 bronze fieldpieces	1902
A		Petosky -	city (at Cushman House Park)	IX-in Dahlgren #249	1904
` \ <b>S</b>	+	Pontiac - OAK AND	Mon't by First Baptist Church	banded 42-pdr + 4 br 6-pdrs	1913 postcard
Ň		Pontiac	cemetery/I.P.Richardson mon't	6 6-pdr bronze guns	1879
AF.		Port Huron - TY CIAIR	city (Pine Grove Park on ptcd)	•	1897
İstoln		Port Huron - "	city (were in cemetery)	4 bronze cannon or fldpcs	1915
9A	+	Port Huron - "	private	several various cannon	?
A		Presque Isle - Same	1988 by lighthouse off Rte 23	steel 3.4" boat how on org	Gerken photo
als		Quincy - BEANCH	GAR 2 for cem (on old pc)	1 cannon	1896
88A	+	Reed City - Ocean	VFW	B-in siege howitzer, M1861	?
J#SA	·	Reese - TUS COIA	GAR (now in cemetery)	3" Ord Rfl No.458	RoIoC
145 A	+	Reese	cemetery	3" Ord Rfl No.677	per K.Leese
7A	•	Richmond - Macomb	GAR 223 (now with reenactors)	1 8-in mortar	1898
Ar Ar		Romeo	GAR 202	1 10-in mortar & 1 24-pdr how	1897
⊌์7ŝ		Saginaw Skyne	GAR 90	1 6.4-in Parrott rifle	1898
67S		Saginaw - '	GAR 375	1 4.2-in Parrott rifle	
28 a		Saranac - Ton's	GAR 153 (now in cemetery)	1 4.2-in Parrott rifle	1897
266N.		Sault St. Marie	GAR 343 Chippewa	2 24-pdr howitzers	1898
		Sault Ste. Marie	"City Hall"	2 fieldpieces on carriages	1898
ა6 <b>(</b> N.	_	Shelby - Ocenia	park	8-in Rodman	old postcard
3 N		South Haven - Van Bute		Rodman	old postcard
JON.	+	St. Clair - 5xx~			old postcard
-GL			city (Palmer Park on old pcd)	4 bronze cannon or fldpcs	1916
รฐพ		St. Johns - Clinton	GAR 156 (courthouse on posted)		1899
85 A	٠.	St. Joseph Borries	GAR 21 (now in park)	XI-in Dahlgren #420	1897
1 A		Stanton Montain	GAR 37	1 8-in mortar	1899
17A	+	Stockbridge tuckem		1 4.2-in Parrott rifle	?
22N		Sturgis - St Juscoph	GAR 73 (Cent. Schl Bldg on pc)	· ·	1897
A.		Sturgis - "	municipal auth (Oaklawn Cem)	1 24-pdr iron howitzer	1873
17A		Sunfield - Entur	GAR 283 (at 115 Main Street)	1 32-pdr & 1 42-pdr guns	1899
43A		Tecumseh Language	GAR 140 (now Brookside Cem)	2 4.2-in Parrott rifles	1897
147A		Thomsonville Benzie		8" siege howitzer, M1861	per R&MH
82 ¥		Three Oaks - Berrien		bronze Spanish gun	1899
1		Three Rivers - 575 sept.	courthouse GAANATraverse	1 bronze 6-pdr, M1841	?
4	+	Traverse City	Courtnouse & A A A A A A A A A A A A A A A A A A	6.4-in navy Parrott rifle #15	?
33v		Union City-Branch	GAR 88 (mon't in park)	2 4.2-in Parrott rifles	1897
145 N.		Vassar- TUSCOLA	GAR 410	1 8-in mortar	1899
145 N		Vassar - ``	village	2 bronze cannon or fldpcs	1916
160 A		Nechou - 24 July 2235	Soldiers' Monument (cemetery)	1 8-in columbiad	1898
_ Z∘N	+	Vicksburg. WIRMAZOC		fldpc firing on old postcard	old postcard
421 <u>ለ</u> 2		Wayne - Same	GAR 261 (at Historical Museum)	2 8-in columbiads	1898
85 A 7		Wayne County	Wayne County Council, VFW	?	?
		White Pigeon St Jesuph		1 24-pdr flank howitzer	1899
<u> ገ</u> ል			GAR 180 (now in Prospect Park)		1901
Ž N		Ypsilanti - "	GAR 41	?	?
Лх		Ypsilanti - N	statue of Governor Mason	?	?



