FORM CWM #61

PAGE 1 OF 4

#### NATIONAL ORGANIZATION

## SONS OF UNION VETERANS OF THE CIVIL WAR

## CIVIL WAR MEMORIAL ASSESSMENT FORM

PLEASE:
<ul> <li>Type or print, using a ball-point pen, when filling out this form. Legibility is critical.</li> </ul>
<ul> <li>Do not guess at the information. An answer of, "Unknown," is more helpful.</li> </ul>
<ul> <li>Include a photograph of each viewable side and label it with name &amp; direction of view</li> </ul>
- Thank You.
Type of Memorial
Monument with SculptureMonument with Cannon
Monument without Sculpture Historical Marker Plaque
Affiliation
G.A.R. (Post Name & No
W.R.C. (Corps Name & No. Weurus ) — Other Amed Order
CITY (Camp Name & No
DUVCW (Tent_Name & No
Other: Original Dedication Date 1916 Please consult any/all newspaper archives for a
local paper's article that would have information on the first dedication ceremony and/or other facts on the memorial.
Please submit a copy of your findings with full identification of the paper & date of publication. Thank you.
Location
The Memorial is currently located at:
Street/Road address or site location Green County Colors C
Street/Road address or site location Greenwood Consets y  City/Village Rockford Township Reckford County Williams Green County
The front of the Memorial faces: North South East West
The American Individual Owner (of private competery that Memorial is located in)
Nome Case worked Case of the Company
Street Address Al Marin ST + Auburn STreet
City Recksed State 14 Zip Code 6/103
Name Greenward Ceretery Dept./Div.  Street Address N. Man ST + Augus ST reet  City Reckfoad State 16 Zip Code 6/103  Contact Person Telephone (815) 962-7523
If the Memorial has been moved, please list former location(s)
Physical Details
Material of Monument or base under a Sculpture or Cannon =Stone Concrete Metal Undetermined
If known name specific material (color of granite, marble, etc.) Gravite


Material of the Sculpture = V Stone Concrete Metal Undetermined If known, name specific material (color of granite, marble, etc.)
Material of Plaque or Historical Marker / Tablet =
Material of Cannon =BronzeIron - Consult known Ordnance Listing to confirm Markings on muzzle = Right Trunion Right Trunion Is inert ammunition a part of the Memorial? <u>N</u> ひ If so, describe
Approximate Dimensions (indicate unit of measure) - taken from tallest / widest points  Monument or Base: Height 2 Width 5 Depth 2 or Diameter  Sculpture: Height 4 Width 4 Depth 2 or Diameter
For Memorials with multiple Sculptures, please record this information on a separate sheet of paper for each statue and attach to this form. Please describe the "pose" of each statue and any weapons/implements involved (in case your photos become separated from this form). Thank you!
Markings/Inscriptions (on stone-work / metal-work of monument, base, sculpture) Maker or Fabricator mark / name? If so, give name & location found
The "Dedication Text" is formed: cut into material raised up from material face  Record the text (indicate any separation if on different sides) Please use additional sheet if necessary.
UNKNOWN
WE know Not from what homes They Come.
THE DO NOT EVEN KNOW Their Names.
WE DO NOT EVEN know Their Names. WE only know They Forght and Direct.
271 1 Police Par Avy March 76 G.L
1 ~ 1
NEVIUS POST 1 G.A.K.
Environmental Setting
(The general vicinity and immediate locale surrounding a memorial can play a major role in its overall condition.)
Type of Location Park Plaza/Courtyard
V Cemetery School
Town Square Tost office
Municipal Building State Capitol Other College Campus
Traffic Circle Library


General Vicinity  Rural (low population, open land)  Town	Suburban (residential, near city) Urban / Metropolitan		
Immediate Locale (check as many as may apply)  Industrial Commercial  Street/Roadside within 20 feet Tree Cover  Protected from the elements (canopy or enclosure  Protected from the public (fence or other barries  Any other significant environmental factor	, indoors) er)		
Condition Information			
Structural Condition (check as many as may appropriate to Monuments with Sculpture, a including the base for Monuments with Cannon. Instability is by a number of factors. Indicators may be obvious or subbase.	ind Monuments without Sculpture • in the sculpture and its base can b	be detected	
	Sculpture	Base	
If hollow, is the internal support unstable/exposed?			
(look for signs of exterior rust)  Any evidence of structural instability?  (look for cracked joints, missing mortar or caulking or plant grow		_	
Any broken or missing parts?  (look for elements (i.e., sword, musket, hands, arms, etc missing due to vandalism, fluctuating weather conditions, etc.)  Any cracks, splits, breaks or holes?  (also look for signs of uneven stress & weakness in the material)			
Surface Appearance (check as many as may a	oply) Sculpture	Base	
White crusting Etched, pitted, or otherwise corroded (on metal) Metallic staining (run-off from copper, iron, etc.) Organic growth (moss, algae, lichen or vines) Chalky or powdery stone Granular eroding of stone Spalling of stone (surface splitting off) Droppings (bird, animal, insect remains) Other (e.g., spray paint graffiti) - Please describe			
Does water collect in recessed areas of the Memorial?		able to tell	

<sup>&</sup>gt; This form may be photocopied. <

Surface Coating  Does there appear to be a coating? Yes No Unable to determine  If known, identify type of coating.  Gilded Painted Varnished Waxed Unable to determine  Is the coating in good condition? Yes No Unable to determine
Basic Surface Condition Assessment (check one)
In your opinion, what is the general appearance or condition of the Memorial? Well maintainedWould benefit from treatmentIn urgent need of treatmentUnable to determine  Overall Description  Briefly describe the Memorial (affiliation / overall condition & any concern not already touched on).  Two Piece province Stone with small flower plot added to The Front in 2001 by represents for ACW (10th provincessary.
Supplemental Background Information In addition to your on-site survey, any additional information you can provide on the described Memorial will be welcomed. Please label each account with its source (author, title, publisher, date, pages). Topics include any reference to the points listed on this questionnaire, plus any previous conservation treatments - or efforts to raise money for treatment. Thank you.
Date of On-site Survey
Your Name Greg Conter
Your Name Greg Conter  Address 1408 Z675 ST. City Rateons  State 16 Zip Code 61108 Telephone (
Please send this completed form to:
Kevin P. Tucker, PDC, Chair
Thank you for your help, and attention to detail.

SONS OF UNION VETERANS OF THE CIVIL WAR National Civil War Memorials Committee







PAGE 1 OF 4

#### NATIONAL ORGANIZATION

# SONS OF UNION VETERANS OF THE CIVIL WAR

## CIVIL WAR MEMORIAL ASSESSMENT FORM

PLEASE:
<ul> <li>Type or print, using a ball-point pen, when filling out this form. Legibility is critical.</li> <li>Do not guess at the information. An answer of, "Unknown," is more helpful.</li> <li>Include a photograph of each viewable side and label it with name &amp; direction of view.</li> </ul>
- Include a photograph of each viewable side and label it with hame & direction of viewable side and label it with him with
Type of Memorial  ✓ Monument with Sculpture  ✓ Monument with Sculpture  ✓ Monument with Oannon  — Historical Marker  — Plaque
Affiliation
G.A.R. (Post Name & No
SUVCW (Camp Name & No.
OUVCW (Camp Name & No)
Other: Original Dedication Date 1897 Please consult any/all newspaper archives for a
Original Dedication Date
Location
The Memorial is currently located at:  Street/Road address or site location Green wood Centery GAR Plot  City/Village Rockford Township Rockford County winnels of
The front of the Memorial faces: North South East West
Sovernment Body, Agency, or Individual Owner (of private cemetery that Memorial is located in)  Name Dept./Div.
Street Address Aubu-N + Main Streets State (L. Zip Code 61/03
City North-only State 10 Zip Code 61/03  Contact Person Telephone (815 ) 962 - 75 23
If the Memorial has been moved, please list former location(s)
·
Physical Details
Material of Monument or base under a Sculpture or Cannon =StoneConcrete Metal Undetermined  If known, name specific material (color of granite, marble, etc.)GrayConcrete
If known, name specific material (color of granite, marble, etc.) Gray Concrete

SUVCW CIVIL WAR MEMORIAL ASSESSMENT FO	ORM (CWM#61)	PAGE 2 OF 4
Material of the Sculpture = Stone If known, name specific material (color of g If the Sculpture is of metal, is it solid ca	Concrete granite, marble, etc.) set or "hollow?"	Metal Undetermined
Material of Plaque or Historical Marker	/ Tablet =	
Material of Cannon =BronzeIro Markings on muzzle = Markings on Left Trunion Is inert ammunition a part of the Memor	on - Consult known Right Trur rial? <u>NO</u> If so, de	Ordnance Listing to confirm
Approximate Dimensions (indicate unimonument or Base: Height W. Sculpture: Height W.	it of measure) - taker /idth <u> </u>	or Diameter _ 3 or Diameter
For Memorials with multiple Sculptures sheet of paper for each statue and attended to the statue and any weapons/impler separated from this form). Thank you!	ach to this form. Pi	case your photos become
Markings/Inscriptions (on stone-work Maker or Fabricator mark / name? If so	o, give name & locat	ion lound
The "Dedication Text" is formed: cu	t into materialr	raised up from material face
Record the text (indicate any separation if on d		
1897		
<b>Environmental Setting</b>		
(The general vicinity and immediate locale surrounding Type of Location	ng a memorial can play a m	ajor role in its overall condition.)
Cemetery "Town Square" Municipal Building Courthouse Traffic Circle	Park Post Office State Capitol College Campus Library	Plaza/Courtyard School Other:


General Vicinity  Rural (low population, open land) Town	Suburban (residential, ne	ear city)
Immediate Locale (check as many as may apply Industrial Commercial Street/Roadside within 20 feet Tree Cov Protected from the elements (canopy or enclose Protected from the public (fence or other bar Any other significant environmental factor	vered (overhanging branches) ure, indoors) rrier)	
Condition Information		
<b>Structural Condition</b> (check as many as may a The following section applies to Monuments <i>with</i> Sculpture including the base for Monuments with <i>Cannon</i> . Instabil by a number of factors. Indicators may be obvious or base.	e, and Monuments without Sculptu ity in the sculpture and its base ca	an be detected
	Sculpture	Base
If hollow, is the internal support unstable/exposed?		
(look for signs of exterior rust)  Any evidence of structural instability?  (look for cracked joints, missing mortar or caulking or plant growth any broken or missing parts?		
(look for elements (i.e., sword, musket, hands, arms, etc r due to vandalism, fluctuating weather conditions, etc.)  Any cracks, splits, breaks or holes?  (also look for signs of uneven stress & weakness in the mat		2
Surface Appearance (check as many as may	apply) Sculpture	Base
Black crusting	—,	
White crusting		
Etched, pitted, or otherwise corroded (on metal	)	
Metallic staining (run-off from copper, iron, etc.) Organic growth (moss, algae, lichen or vines)		
Chalky or powdery stone		-
Granular eroding of stone	-	1
Spalling of stone (surface splitting off) Droppings (bird, animal, insect remains)		
Other (e.g., spray paint graffiti) - Please describ	e	
Does water collect in recessed areas of the Memori	al? Yes No L	Jnable to tell


Thank you for your help, and attention to detail.

Sons of Union Veterans of the Civil War National Civil War Memorials Committee



LGAR Floral
UNN, Frected
1885
Greenwood Cem.
Rockford, IL





Block Floral Surround Added IN 2981 (140= ANNIN OF ACW) By reenactors of Battery G, 2 IL L.A.