PAGE 1 OF 4

NATIONAL ORGANIZATION

SONS OF UNION VETERANS OF THE CIVIL WAR

CIVIL WAR MEMORIAL ASSESSMENT FORM

PLEASE:	
 Type or print, using a ball-point pen, when 	filling out this form. Legibility is critical.
 Do not guess at the information. An answer 	그리고 있는 사람들이 그 전 그리고 그렇게 되었다. 그런데 이번에 되었다고 되었다. 그런데 그런 프랑스 그런데 사람들이 되었다. 그런데
and the control of the state of the control of the	de and label it with name & direction of view
include a priotograph of each viewable sic	
Tune of Memorial	- Thank You.
Type of Memorial	
Monument with Sculpture	Monument with Cannon
$ ilde{ imes}$ Monument <u>without</u> Sculpture	Historical Marker Plaque
Affiliation	
G.A.R. (Post Name & No) MOLLUS
W.B.C. (Corne Name & No.	Other Allied Order
W.R.C. (Corps Name & No	(Disease describe helevi)
SUVCW (Camp Name & No	(Please describe below)
DUVCW (Tent Name & No	1 100 100 100 100 100 100 100 100 100 1
Other: City of Lowell and Commonwealth of Massachu	ISERTS
Original Dedication Date April 19, 1865 local paper's article that would have information on the first de	Please consult any/all newspaper archives for a
Please submit a copy of your findings with full identification of	the paper & date of publication. Thank you.
Location	
The second secon	
The Memorial is <i>currently</i> located at:	of Marrimaak Araband & Dutton Streets
Street/Road address or site location Intersection City/Village Lowell Township	To Merrimack, Archand & Dutton Streets
City/Village Lowell Township	County Middlesex
The front of the Memorial faces: North	× South East West
Government Body, Agency, or Individual Owner (of private cemetery that Memorial is located in)
Name City of Lowell	Dept./Div. Parks, Recreation and Cemeteries
Government Body, Agency, or Individual Owner (of Name City of Lowell Street Address 50 Arcand Drive, John F. Kennedy City	vic Center
City Lowell Contact Person Tom Bellegarde, Commissioner	State MA Zip Code 01852
Contact Person Tom Bellegarde, Commissioner	Telephone (978) 970-4171
Annul state from Send from Send and Annu Send annu sons annu sons annu sons annu sons annu sons annu sons annu	- , , , , , , , , , , , , , , , , , , ,
If the Memorial has been moved, please list for	ormer location(s)
그래요 그 아이들이 그렇게 그렇게 되었다면 하셨습니까? 그리고 있다면 하는 사람들이 그리면서 그래요 하는데 그는 것으로 하는데 하나 아이들이 되는데 하는데 하는데 하는데 하는데 하는데 하는데 하는데 하는데 하는데 하	
Physical Details	
Material of Monument or base under a Sculpture or Cannon	- XStans Consusts Motel Hadetavariand
If known, name specific material (color of granite,	marble etc.) Concord Granite
ii kilowii, name specilic material (color of granite,	marble, etc.)

If known, name specific materia	StoneConcrete al (color of granite, marble, etc.) s it solid cast or "hollow?"	
Material of Plaque or Historic	cal Marker / Tablet =	
Markings on muzzle = Markings on Left Trunion	nzeIron - Consult know Right Tr	union
Monument or Base: Height _	ndicate unit of measure) - tak 27 ft. Width ^{15 ft.} Depth Width Depth	15 ft or Diameter
sheet of paper for each state	Sculptures, please record thue and attach to this form. Foons/implements involved (in ank you!	Please describe the "pose" of
Markings/Inscriptions (on s Maker or Fabricator mark / na	stone-work / metal-work of rame? If so, give name & loca	monument, base, sculpture) ation found Gorham founders
The "Dedication Text" is form	ed: _X cut into material	raised up from material face
ADDISON O. WHITNEY BORN IN WA	ration if on different sides) Please LDO, ME, OCT. 30, 1839 LUTHER C. L ELL IN THE 6TH M.V.M. TO THE DEFE	ADD BORN IN ALEXANDRIA VA
	THE ATTACK ON THEIR REGIMENT	
	MMONWEALTH OF MASSACHUSETTS	
DEDICATED THIS MONIMENT TO TH	HEIR MEMORY APRIL 19 1865	
(On bronze plaque:) CHARLES A. TAY	LOR CO. D 6TH M.V.M. THE FIRST TO	FALL IN DEFENSE OF THE
UNION BALTIMORE, APRIL 19, 1861	"NORTHING IS HERE FOR TEAR, NO	THING TO WAIL OR KNOCK THE
	EMPT, DISPRAISE, OR BLAME, NOTH	ING BUT WELL AND FAIR AND
WHAT MAY QUIET US IN A DEATH S	O NOBLE.	
Environmental Setting		
(The general vicinity and immediate loc Type of Location	ale surrounding a memorial can play a n	najor role in its overall condition.)
Cemetery Town Square" Municipal Building Courthouse Traffic Circle	Park Post Office State Capitol College Campus Library	Plaza/Courtyard School Other:


	Suburban (residential, n Urban / Metropolitan	ear city)
Immediate Locale (check as many as may apply) Industrial _X Commercial _X Street/Roadside within 20 feet Tree Covered _ Protected from the elements (canopy or enclosure, in Protected from the public (fence or other barrier) _ Any other significant environmental factor	ndoors)	
Condition Information		1 mm/ mm 10/0 feet floor mas 1000
Structural Condition (check as many as may apply)	
The following section applies to Monuments with Sculpture, and	N. B. Branco de la companio della co	ıre -
including the base for Monuments with <i>Cannon</i> . Instability in to by a number of factors. Indicators may be obvious or subtle base.		
	Sculpture	Base
If hollow, is the internal support unstable/exposed?		
(look for signs of exterior rust) Any evidence of structural instability? (look for cracked joints, missing mortar or caulking or plant growth)	-	
Any broken or missing parts? (look for elements (i.e., sword, musket, hands, arms, etc missing due to vandalism, fluctuating weather conditions, etc.)	man promotions	-
Any cracks, splits, breaks or holes? (also look for signs of uneven stress & weakness in the material)	-	_X_
Surface Appearance (check as many as may appl		
Black crusting	Sculpture	Base
White crusting		
Etched, pitted, or otherwise corroded (on metal)	NAME AND POST	
Metallic staining (run-off from copper, iron, etc.)	manual money money	× × × ×
Organic growth (moss, algae, lichen or vines)	page 1000 mm	- × -
Chalky or powdery stone	desired record	
Granular eroding of stone	-	- ×
Spalling of stone (surface splitting off) Droppings (bird, animal, insect remains)	gaptered may	-×.
Other (e.g., spray paint graffiti) - Please describe		
Does water collect in recessed areas of the Memorial? _	Yes No _ _X U	nable to tell

Surface Coating
Does there appear to be a coating? Yes _X No Unable to determine
If known, identify type of coating.
Gilded Painted Varnished Waxed Unable to determine
Is the coating in good condition? Yes No Unable to determine
Basic Surface Condition Assessment (check one)
In your opinion, what is the general appearance or condition of the Memorial? Well maintained Would benefit from treatment In urgent need of treatment Unable to determine
Overall Description
Briefly describe the Memorial (affiliation / overall condition & any concern not already touched on) .
Monument consists of a granite obelisk adorned with two bronze medallions one depicting the seal for the State of
Massachusetts and the other depicting the seal for the City of Lowell. Beneath the obelisk is a granite base with
four projections and inscriptions commemorating Luther C. Ladd and Addison O. Whitney who died during battle in
Baltimore on April 19, 1861. Another plaque commemorates Charles A. Taylor who was the first to die in the
Baltimore battle on April 19, 1861. All seams in urgent need of sealing. Plant materials growing in cracks. Bronze
plaques staining granite base. Pieces of wreath sculptures and base pieces broken off of granite base.
Supplemental Background Information In addition to your on-site survey, any additional information you can provide on the described Memorial will be welcomed. Please label each account with its source (author, title, publisher, date, pages). Topics include any reference to the points listed on this questionnaire, plus any previous conservation treatments - or efforts to raise money for treatment. Thank you.
Inspector Identification
Date of On-site Survey 06/07/2011
Your Name Kevin Tucker Address 58 Forest Street City Wakefield
Address 58 Forest Street City Wakefield State MA Zip Code 01880 Telephone
State Zip Gode Telephone (
Please send this completed form to:
Bruce B. Butgereit, PDC, Chair


Thank you for your help, and attention to detail.

Sons of Union Veterans of the Civil War National Civil War Memorials Committee





















PAGE 1 OF 4

NATIONAL ORGANIZATION

SONS OF UNION VETERANS OF THE CIVIL WAR

CIVIL WAR MEMORIAL ASSESSMENT FORM

Type of Memorial	
Monument with Sculpture	Monument with Cannon
Monument without Sculpture	Historical Marker Place
A 55111 41	
Affiliation	2 10 111
G.A.R. (Post Name & No	
W.R.C. (Corps Name & No	
SUVCW (Camp Name & No	
DUVCW (Tent Name & No Other: None	
Please submit a conv of your findings with full identifi	
	ne first dedication ceremony and/or other facts on the medication of the paper & date of publication. Thank you.
Location	
Location The Memorial is currently located at:	cation of the paper & date of publication. Thank you.
Location The Memorial is currently located at: Street/Road address or site locationA	cation of the paper & date of publication. Thank you.
Location The Memorial is currently located at: Street/Road address or site locationA	cation of the paper & date of publication. Thank you.
Location The Memorial is currently located at: Street/Road address or site location _A City/Village	cation of the paper & date of publication. Thank you. reand & Dutton Streets County Middlesex
Location The Memorial is currently located at: Street/Road address or site location _A City/Village	cation of the paper & date of publication. Thank you. Cand & Dutton Streets County Middlesex orth South East West
Location The Memorial is currently located at: Street/Road address or site location _A City/Village	cation of the paper & date of publication. Thank you. Cand a putton Streets County Middlesex orth South East West wher (of private cemetery that Memorial is located in
Location The Memorial is currently located at: Street/Road address or site location _A City/Village	cation of the paper & date of publication. Thank you. Cand & Dutton Streets County Middlesex orth South East West winer (of private cemetery that Memorial is located in
Location The Memorial is currently located at: Street/Road address or site location _A City/Village	cation of the paper & date of publication. Thank you. Cand a Dutton Streets County Middlesex orth South East West wher (of private cemetery that Memorial is located in oric Dept./Div.
Location The Memorial is currently located at: Street/Road address or site location _A City/Village	cation of the paper & date of publication. Thank you. Cand & Dutton Streets County Middlesex orth South East West winer (of private cemetery that Memorial is located in oric Dept./Div. State Zip Code
Location The Memorial is currently located at: Street/Road address or site location _A City/Village	cation of the paper & date of publication. Thank you. Cand & Dutton Streets County Middlesex orth South East West winer (of private cemetery that Memorial is located in oric Dept./Div. State Zip Code
Location The Memorial is currently located at: Street/Road address or site location _A City/Village	cation of the paper & date of publication. Thank you. Cand a putton Streets County Middlesex orth South East West wher (of private cemetery that Memorial is located in oric Dept./Div. State Zip Code Telephone ()
Location The Memorial is currently located at: Street/Road address or site location _A City/Village	cation of the paper & date of publication. Thank you. Cand a putton Streets County Middlesex orth South East West wher (of private cemetery that Memorial is located in oric Dept./Div. State Zip Code Telephone ()
Location The Memorial is currently located at: Street/Road address or site location _A City/Village	cation of the paper & date of publication. Thank you. Cand a putton Streets County Middlesex orth South East West wher (of private cemetery that Memorial is located in oric Dept./Div. State Zip Code Telephone ()

>This form may be photocopied.

Material of the Sculpture = Stone Concrete Metal Undetermined If known, name specific material (color of granite, marble, etc.) Grey granite If the Sculpture is of metal, is it solid cast or "hollow?"
Material of Plaque or Historical Marker / Tablet = Commemorative Plaque
Material of Cannon =BronzeIron - Consult known Ordnance Listing to confirm Markings on muzzle = Markings on Left Trunion Right Trunion Is inert ammunition a part of the Memorial? If so, describe
Approximate Dimensions (indicate unit of measure) - taken from tallest / widest points Monument or Base: Height Width Depth or Diameter Sculpture: Height Width Depth or Diameter
For Memorials with multiple Sculptures, please record this information on a separate sheet of paper for each statue and attach to this form. Please describe the "pose" of each statue and any weapons/implements involved (in case your photos become separated from this form). Thank you!
Markings/Inscriptions (on stone-work / metal-work of monument, base, sculpture) Maker or Fabricator mark / name? If so, give name & location found
The "Dedication Text" is formed: X cut into material raised up from material face
Record the text (indicate any separation if on different sides) Please use additional sheet if necessary. ADDISON OF INEY BORN IN WEITER O ME, OCT [112] 18 FILLEY.] 9/ LUTHER C. LADD BORN IN ALEXANDRIA VA DEC 22 184 FILLEY.] MARCHED FROM LOWELL IN THE FILLEY.] DEFENSE OF THE NATIONAL CAPITAL AND FELL MORTALLY WOUNDED IN THE ATTACK ON THEIR REGIMENT WHILE PASSING THROUGH! BALTIMORE APRIL 19 1861 THE COMMONWEALTH OF MASSACHUSETTS AND THE CITY OF LOWELL DEDICATE THIS MONUMENT TO THEIR MEMORY APRIL 19, 1865.
Environmental Setting (The general vicinity and immediate locale surrounding a memorial can play a major role in its overall condition.)
Type of Location Cemetery Park Plaza/Courtyard Town Square School Municipal Building State Capitol Other: Courthouse College Campus Traffic Circle Library

	ourban (residential, nea oan / Metropolitan	ar city)
Immediate Locale (check as many as may apply) Industrial Street/Roadside within 20 feet Protected from the elements (canopy or enclosure, Protected from the public (fence or other barrier) Any other significant environmental factor	indoors)	
Condition Information		
Structural Condition (check as many as may apply) The following section applies to Monuments with Sculpture, and M the base for Monuments with Cannon. Instability in the sculptur number of factors. Indicators may be obvious or subtle. Visually ex	e and its base can be de	tected by a
	Sculpture	Base
If hollow, is the internal support unstable/exposed? (look for signs of exterior rust) Any evidence of structural instability? (look for cracked joints, missing mortar or caulking or plant growth) Any broken or missing parts? (look for elements (i.e., sword, musket, hands, arms, etc missing due to vandalism, fluctuating weather conditions, etc.) Any cracks, splits, breaks or holes? (also look for signs of uneven stress & weakness in the material)	× ×	<u>×</u>
Surface Appearance (check as many as may apply)		
Black crusting White crusting Etched, pitted, or otherwise corroded (on metal) Metallic staining (run-off from copper, iron, etc.) Organic growth (moss, algae, lichen or vines) Chalky or powdery stone Granular eroding of stone Spalling of stone (surface splitting off) Droppings (bird, animal, insect remains) Other (e.g., spray paint graffiti) - Please describe	Sculpture	Base
	and some most control of the	
Does water collect in recessed areas of the Memorial?	Yes X NoUn	able to tell

Surface Coating Does there appear to be a coating? Yes No Unable to determine If known, identify type of coating Gilded Painted Varnished Waxed Unable to determine Is the coating in good condition? Yes No Unable to determine
Basic Surface Condition Assessment (check one) In your opinion, what is the general appearance or condition of the Memorial? Well maintained Would benefit from treatment In urgent need of treatment Unable to determine
Overall Description Briefly describe the Memorial (affiliation / overall condition & any concern not already touched on).
THE LADD-WHITNEY MONUMENT IS LOCATED IN MONUMENT
SQUARE IN THE DOWNTOWN LOWELL HISTORIC DISTRICT.
THE MONUMENT WAS DESIGNED BY THE ARCHITECTURAL
FIRM WOODSTOCK & MEECHAM IN 1865/1867, AND WAS
DEDICATED APRIL 19, 1865. THE FORM OF THE SCULPTURE
A ALLEN ADVICE ON TOP OF A COMMITS PLINIFF MYST
BASE, THE MONUMENT IS BUILT OF CONCORD (N. H.) GRANITE BY RUNELS, Supplemental Background Information (LOUGH, & COMPANY OF LOWELL, AT A In addition to your on-site survey, any additional information you can provide on the described
BASE, THE MONOMENT IS BUTEL OF COMPANY OF LOWELL AT A
Supplemental Background Information COST OF ABOUT #7,500.
In addition to your on-site survey, any additional information you can provide on the described
Memorial will be welcomed. Please label each account with its source (author, title, publisher,
date, pages). Topics include any reference to the points listed on this questionnaire, plus any
previous conservation treatments - or efforts to raise money for treatment. Thank you.
JONE LL CULTURAL RESOURCES INVENTORY, PAGES (7). COWLEY, PUBLIC MENUMENTS OF
Inspector Identification
Date of On-site Survey
Your Name (atherine (5: LIPPE) CENTER
Address Lowell Historic Board, J.E.K. CIVICA City Lowell
State MA Zip Code 01857 Telephone (

Please send this completed form to:

Douglass R. Knight, Camp Commander William Tabor Camp #162 (Methuen) Department of Massachusetts Sons of Union Veterans of the Civil War Post Office Box 955 Salem, N.H. 03079

Thank you for your help, and attention to detail.

Sons of Union Veterans of the Civil War National Civil War Memorials Committee

* AVAILABLE AT THE POLLARD MEMORIAL LIBRARY IN LOWELL.

LOWELL CULTURAL RESOURCES INVENTORY

ID	ENTIFICATION	MERRIMACK STREET, ARCAND DRIVE, & DUTTON ST. MAP	SHEET # 7
1)	CURRENT OWNER	City of Lowell OWNER	OCCUPIED no
2)	HISTORIC NAME	Monument Square	
3)	CURRENT NAME	same	
4)	PROPERTY TYPE	undeveloped 5) ZONING CLASSIFICATION	N B1
	TO A STATE OF THE PARTY OF THE	exempt STATUS clear	
7)	WITHIN BOUNDARIES OF	LHPD, City Hall HD, Merrimack-Middle Streets H	D
ит	SMODICAL ABSTRACT		
-	STORICAL ABSTRACT		
1)	CONSTRUCTION DATE _		-11"
2)		documented: Cowley: "Public Monuments of Low	
		Woodstock & Meecham (Ladd-Whitney Monument) City of Lowell	
		City of Lowell Memorial UF_n/a	
		ROPERTY _no DATE	
		10 2012	
	, Jooked		
DE	SCRIPTIVE DATA		
-	ARCHITECTURAL STYLE	VIEW FROM east PHOTO TAKEN Ma	v 1979
-/	n/		ada and and and
2)	PRESENT USE:		
	GF Memorial		
	UF n/		
3)	NO OF STORIES n/		*****
4)	PROP SQ FT 3,928		
5)	PLANp/a		1
6)	ROOFn/a	- Market	
7)	STRUCTURAL SYSTEM		3-
	n/a		
8)	OUTBUILDINGS		-1-4 PET
	none		Tan-
9)	MATERIALS:		
	FOUNDATION		
	none	The state of the s	_ *************************************
	FACADEn/a		10
	TRIMn/a		
10)	NOTABLE SURFACE & L.	ANDSCAPE ELEMENTS two monuments-Winged Victory, o	belisk

VI	SUAL ASSESSMENT					
1)	CONDITION OF BUILDING FABRIC		n/a			
2)	IF DETERIORATED, CAUSES		n/a			
3)	INTEGRITY OF HISTORIC BLDG FABRIC:	GF	n/a			
		UF	n/a			
4)	SURROUNDING LAND USES commercial,	industrial,	institutional,	railroad,	cana1	frontage
5)	INTEGRITY OF PROP'S HIST SETTING _	severely di	srupted historic	setting		
()	TARODENANCE OF BROD TO UTSE SETTING	focal point	t in area			

MERRIMACK STREET, ARCAND DRIVE, & DUTTON STREET

ADDITIONAL DESCRIPTION

ADDRESS

A granite obelisk memorializing Lowell's Civil War dead and a bronze statue of Winged Victory are located on this triangular park known as Monument Square. The obelisk, which occupied the westernmost portion of the triangle, is twenty-seven-and-a-half feet high and rests on a plinth which features circular commemorative plaques. The plaques bear the dates of Luther C. Ladd and Addison O. Whitney, who "fell mortally wounded in the attack on their regiment, while passing through Baltimore, April 19, 1861." Another plaque bears a quotation from Milton's "Samson Agonister" (See Fig. 1). Beneath the raised plinth are four granite bier-like projections (Fig. 2). Built of Concord (N.H.) granite by Runels, Clough, and Company of Lowell, at a cost of about \$4,500, the obelisk was designed by Woodstock and Meecham of Boston. (Cowley, "Public Monuments of Lowell," 1895, p. 1.) The state treasury provided half the sum and the city of Lowell appropriated a similar amount.

In 1867, a bronze statue of Winged Victory was placed at the eastern end of the square. The bronze figure was donated by Dr. J. C. Ayers. Cowley notes that "the Greek goddess Nike or Victory was generally represented with wings to denote the fickleness of nature." Undoubtedly, the choice of location for the present City Hall, built in 1893, was influenced by the proximity of Monument Square since it provides a dignified foreground for that imposing Romanesque civic building. Monument Square is a focal point which symbolizes the heart of Lowell.

ADDITIONAL HISTORICAL INFORMATION

The small, triangular-shaped park in the center of the intersection of Merrimack Street, Arcand Drive, and Dutton Street became known as Monument Square in 1865. This triangular configuration first appears as an unmarked lot of land on the 1841 map of Lowell. At that time Moody Street formed this site's northern boundary. Coburn notes that "the earliest public commencement of a plan to honor the last resting place of the first victims of the war was made in Mayor Hosford's inaugural address of January 4, 1863." (Coburn, History of Lowell, p. 336.) Hosford suggested that Lowellians provide a "Heroes' Field" for Luther C. Ladd and Addison O. Whitney.





Figure 2

U. of Lowell Library, Special Collections photo file.



The Ladd and Whitney monument was dedicated on June 17, 1865. The statue of Victory, donated by Dr. J. C. Ayer, was added to the eastern portion of the square in 1867. The triangular configuration of the "square" has remained essentially unchanged since the 1860s. The appearance of the square's "frame" has been drastically altered by the disappearance of the Merrimack Hotel, Associates Hall and other nineteenth century buildings, and of course, by the construction of the new City Hall in 1893. (See Figure 3).

Sources

1841, 1850 Lowell maps.


1879, 1896, 1906, 1924 Lowell atlases.

"Public Monuments of Lowell," a paper read by Charles Cowley, May 21, 1895.

U. of Lowell Library, photo file

ARCHEOLOGICAL COMMENT

There has never been any structures located on this site. Therefore, the archeological potential is low.



View from: West. Photo taken May 1979.





Figure 1

U. of Lowell Library, photo file.



View from: West. Photo taken: May 1979.




Figure 4

View from: Northwest. Photo taken: May 1979.

Photos by SBRA.

Daviding to save war monuments

New Jersey is at the forefront of an effort to maintain Civil War markers at Gettysburg.

> By Juan C. Rodriguez INQUIRER SUBURBAN STAFF

Other than the constant buzz of visitors and grind of tour buses, the historic fields at Gettysburg are tranquil. On a spring morning it is hard to imagine the rolling hills in south-central Pennsylvania as the site of one of the bloodiest battles in American history.

Only the monuments, made of bronze and stone, attest to the boom of cannons and gunfire and the thousands of Union and Confederate soldiers whose struggle over three days set the course for the United States.

Though the 6,000 acres of battlefields are quiet, a new charge is being led by history buffs and politicians to preserve the 1,400 monuments, which commemorate the infantries and regiments from 33 states. The monuments, some dating to 1867, were placed there by Civil War veterans and veterans' groups.

The markers, some as small as headstones, others as large as chapels, have fallen into disrepair from acid rain, vegetation overgrowth and vandalism. National Park Service officials, who are in charge of maintaining the markers, say they are underfunded and cannot maintain the monuments. Now New Jersey is leading a move to get state tax dollars to pay for restoring its 13 monuments there.

Bruce Sirak, a history buff and Civil War reenactor from Burlington Township, is on the front line of the preservation push. He was instrumental in persuading state legislators to introduce a bill that, if passed, would make New Jersey the first Union state to spend public money for preserving the monuments.

John McKenna, assistant superintendent of parks at Gettysburg National Military Park, said that despite a recent \$1 million allocation from Congress for the park, funds designated for the monument restoration are thin.

"We have 1,400 monuments in the park, and each year we have enough money to maintain one," McKenna said. "It's a constant battle."

Sirak, 44, has been a Civil War buff since he was 10. He jumped into the preservation struggle in 1997 when he volunteered to be chairman of New Jersey's committee to preserve the monuments.

"This is my way of honoring the men that fought in the Civil War," Sirak said.

Twice a year he dons his blue Union uniform, dusts off his replica 1863 Springfield musket, and joins members of the Camp Olden Civil War Roundtable in reenactments of the battle at Gettysburg and Neshaminy.

His steering of the New Jersey monument preservation effort caught the attention of lawmakers.



MICHAEL PLUNKETT / Inquirer Suburbar

Deanis Sirak shows brother Bruce (right) damage to the marker honoring the 1 New Jersey Infantry. States are being asked to help pay for repairs at Gettysbu

State Sen. Diane Allen (R., Burlington) introduced a bill Feb. 25 to spend \$55,335 to preserve New Jersey's monuments. About \$16,000 would be used to make immediate repairs, such as filling in cracks, cleaning off stains, and reinforcing foundations. The remainder would go into a trust account to earn interest for future repairs.

Designating state money for the monuments would ensure they will always he maintained, Allen said. "The federal government is simply doing its job," she said. "We can't wait them, because they are not going to picl the bill. We must do this so generation come may be able to know what New Jerdid and what it stands for."

Of the 165,000 soldiers who fought at a tysburg, about 5,400 were from New Jer regiments.

The years have not been kind to the See GETTYSBURG on B5

A new battle to save Gettysburg markers

GETTYSBURG from B1 monuments that mark their participation.

The monument for the 13th New Jersey Infantry is perhaps in the most urgent need of repair. The granite slab, featuring a soldier on one knee firing a rifle, is stained and cracked. The hammer on the rifle and a part of the gunner's cap are missing due to vandalism.

The movement to get states to pay for the maintenance was started by Pennsylvania State Rep. Harry Readshaw (D., Allegheny).

Kathi Schue, a legislative assistant for Readshaw, said Louisiana and Mississippi, both Confederate states, were the first to pay for restoring their markers. Maryland, which was a border state with divided sympathies, is also sponsoring restoration. So far, the Garden State is the only entirely Union state to propose using public funds, Schue said.


"New Jersey is the first Northern state to stick its head out there and say, 'We're going to do something,' " Schue said.

She uses New Jersey as an example to persuade the other states to get involved. Last month, a parallel New Jersey bill was introduced in the Assembly. Although both bills are winding their way through committees, Schue said New Jersey "hit a home run."




The First New Jersey Brigade monument is the largest of the state's 13 memorials in the park.

"If we're going to do this job, it will be up to the people," she said. "If the monuments don't get the preservation they need, they are not going to be there for the next generation to say, 'My great-great-grand-father died here.'"




Brothers Bruce and Dennis Sirak (right) check out the First New Jersey Brigade monument. There are 1,400 monuments in the park.



MICHAEL PLUNKETT / Inquirer Suburban Staff

The small New Jersey Battery A monument stands in the shadow of one of the park's most famous works, the Pennsylvania Memorial.



Harley Dakin with Civil War era artillery

Courthouse cannons ruled 'fit for duty'

itizens of Tuscarawas County can rest easy. The two cannons guarding the courthouse square have been ruled fit for duty, in a manner of speaking.

The Sons of Union Veterans of the Civil War organization has taken on a project to determine the condition of the many Civil War cannons placed in parks, courthouses and other public areas. A list sent to SUVCW members included the two at New Philadelphia and Harley Dakin of Newcomerstown, a member of Sgt. Richard Enderlin Post No. 73, was designated to conduct an inspection.

Dakin found them to be "wellmaintained and in generally good condition. The residents of New Philadelphia and Tuscarawas County have exhibited and maintained these monuments well over the many years."

According to background information, the cannons were Rodman guns and prototypes manufactured in 1861. While the foundry isn't known, the foundry code is FPF; they are



Steve Long

Commentary

cannons and send some metal in his direction.

Speaking raiders, Matthew J. Gladman of Tippecoe has just produced a softcover book with photographs, titled "Raider Pride A compilation of Freeport-Lakeland basketball.

1929-1999."

Using his experience as a journalist and statistician (Lakeland Class of '83), Gladman has assembled 112 pages of material. And since this may have been (or maybe not) the last year for Lakeland, the publication is timely. It is available for \$25 at Milleson Insurance, the Clarence Lannum home and Lakeland High in Freeport and C&J Trading Post at Piedmont, or by calling (740) 658-3416.