FORM CWM #61 Page 1 of 4

NATIONAL ORGANIZATION SONS OF UNION VETERANS OF THE CIVIL WAR

CIVIL WAR MEMORIAL ASSESSMENT FORM

PLEASE:

- 1. Type or print, using a ball-point pen, when filling out this form. Legibility is critical.
- 2. Do not guess at the information. An answer of, "Unknown," is more helpful. .Include a photograph of each viewable side and label it with name & direction of view.

- Thank You.

Type of Memorial Monument with Sculpture Monument with Cannon Monument without Sculpture Historical Marker Plaque Other (flag pole, G.A.R. buildings, stained glass windows, etc.)
Affiliation
G.A.R. (Post Name & No)M.O.L.L.U.S
SUVCW (Camp Name & No) (Please describe below)
WRC (Corps Name & No)
ASUVCW (Aux Name & No)
DUVCW (Tent Name & No)
LGAR (Circle Name & No
Other
article that would have information on the <i>first</i> dedication ceremony and/or other facts on the memorial. Please submit a copy your findings with full identification of the paper & date of publication. Thank you. Location The Memorial is <i>currently</i> located at: Street/Road address or site location 114 West Merrick Road City/Village Freeport Township County Nassau State New York
The front of the Memorial faces: North _s South East West Government Body, Agency, or Individual Owner (of private cemetery that Memorial is located in) Name _Freeport Memorial Library
Street Address 114 West Merrick Road City
Dept./Div.
Regina Feeney Telephone () 516 379-3274
If the Memorial has been moved, please list former location(s).

FORM CWM #61 Page 2 of 4

Physical Details

Material of Monument or base under a Sculpture or Cannon =Stone Concrete Metal Undetermined If known name specific material (color of granite, marble, etc.) Light Gray				
SUVCW CIVIL WAR				
Material of the Sculpture = Storing If known, name specific material (co If the Sculpture is of metal, is it soli	lor of granite, marble, etc.)			
Material of Plaque or Historical Ma	rker / Tablet =			
Material of Cannon =Bronze _ Markings on muzzle =				
Markings on Left Trunion_ Is inert ammunition a part of the M	Right Trunion			
Is inert ammunition a part of the M	emorial? If so, describe _			
Approximate Dimensions (indica Monument or Base: Height 66" Sculpture: Height Width	te unit of measure) - taken from Width 12' Depth 3' c Depth or Diamete	tallest / widest points or Diameter er		
For Memorials with multiple Sculpt for each statue and attach to this for weapons/implements involved (in o	orm. Please describe the "pose"	of each statue and any		
Markings/Inscriptions (on stone-Maker or Fabricator mark / name? If				
The "Dedication Text" is formed: $\underline{\times}$	×× cut into material raised u	p from material face		
Record the text (indicate any separa THEIR SUPREME SACRIFICE GAVE US OUR TOMO				
AND FRIENDS MAY 29 2000		······································		
CIVIL WAR 1861-1865 TREADWELL BEDELL WII				
WILLIAM R MEAD DANDRIDGE BP MOTT JOSEI WILLIAM SEAMAN CORNELL L SIMONSON AS	PH MOTT ENOCH MULLINER ELIJAH K RAY A SMITH VANDERVEER SMITH	NOR		
Environmental Setting (The general vicinity and immediate locale s	urrounding a memorial can play a major r	ole in its overall condition.)		
Type of Location	and a major r	o		
Cemetery	Park	Plaza/Courtyard		
"Town Square"	Post Office	School		
Municipal Building	State Capitol	Other:		
Courthouse	College Campus			
Traffic Circle	<u>×××</u> Library			

FORM CWM #61 Page 3 of 4

General Vicinity Rural (low population, open land) Town	Suburban (resident Urban / Metropolita	
Immediate Locale (check as many as may apply) Industrial xxxx Commercial Street/Roadside within 20 feet Tree Covered (composed from the elements (canopy or enclosure, incomposed from the public (fence or other barrier) Any other significant environmental factor	doors)	
Condition Information		
Structural Condition (check as many as may apply)		
The following section applies to Monuments with Sculpture, and including the base for Monuments with Cannon. Instability in the number of factors. Indicators may be obvious or subtle. Visually	sculpture and its base can b	e detected by a
	Sculpture	Base
If hollow, is the internal support unstable/exposed?		
(Look for signs of exterior rust) Any evidence of structural instability?		
(Look for cracked joints, missing mortar or caulking or plant gr	owth)	
Any broken or missing parts? (Look for elements (i.e., sword, musket, hands, arms, etc mi	ssing	
due to vandalism, fluctuating weather conditions, etc.)	33mg	
Any cracks, splits, breaks or holes? (Also look for signs of uneven stress & weakness in the material)	ial)	
Surface Appearance (check as many as may apply)		
	Sculpture	Base
Black crusting		
White crusting Etched pitted or otherwise correded (on metal)		
Etched, pitted, or otherwise corroded (on metal) Metallic staining (run-off from copper, iron, etc.)		
Organic growth (moss, algae, lichen or vines)		
Chalky or powdery stone		
Granular eroding of stone		
Spalling of stone (surface splitting off)		
Droppings (bird, animal, insect remains) Other (e.g., spray paint graffiti) - Please describe		
Door water collect in recogned areas of the Memorial?	Voc. vvv. No	to toll
Does water collect in recessed areas of the Memorial?	_ 1 69 ~~ INO OHADIE	to tell

FORM CWM #61 Page 4 of 4

_	•		_	4.5	
911	rta	\sim	(· ^	atin	\sim
Ju	ııa	して	\mathbf{v}	aun	ч

Does there appear to be a coating? Yes _xxx_ No Unable to determine If known, identify type of coating.			
Gilded Painted Varnished Waxed Unable to determine			
Is the coating in good condition? Yes No Unable to determine			
Basic Surface Condition Assessment (check one)			
In your opinion, what is the general appearance or condition of the Memorial? xxx Well maintained Would benefit from treatment In urgent need of treatment Unable to determine			
Overall Description			
Briefly describe the Memorial (affiliation / overall condition & any concern not already touched on). Monument is in excellent condition. Bronze "Defenders of Freedom" plaques are mounted on the library wall behind the monument.			
An "X" has been scratched into the plaque next to "War of 1812" and "World War II" On the upper facade of the building "Gettysburg" is one of			
twelve battles inscribed. The other battles are mostly from World War 1.			
Inside of the Memorial Library is a room dedicated as a war memorial. A large bronze plaque hangs on the north wall 'In Memoriam" with the names of Freeport			
residents who gave their lives during the Civil War, War With Spain, and "The World War" (WWI). The plaque was dedicated on Memorial Day, 1928.			
On the south side of the room hangs a plaque of the Gettysburg Address.			

Supplemental Background Information

In addition to your on-site survey, any additional information you can provide on the described Memorial will be welcomed. Please label each account with its source (author, title, publisher, date, pages). Topics include any reference to the points listed on this questionnaire, plus any previous conservation treatments - or efforts to raise money for treatment. Thank you.

Inspector Identification

Date of On-site Survey April 30, 2018	
Your Name Christopher Shand	
Address 1854 Old Mill Road	City Merrick
State NY Zip Code 11566 T	elephone (
What Order or Organization is submitter a n	nember of? Moses A. Baldwin Camp #544, SUVCW

Please send this completed form to

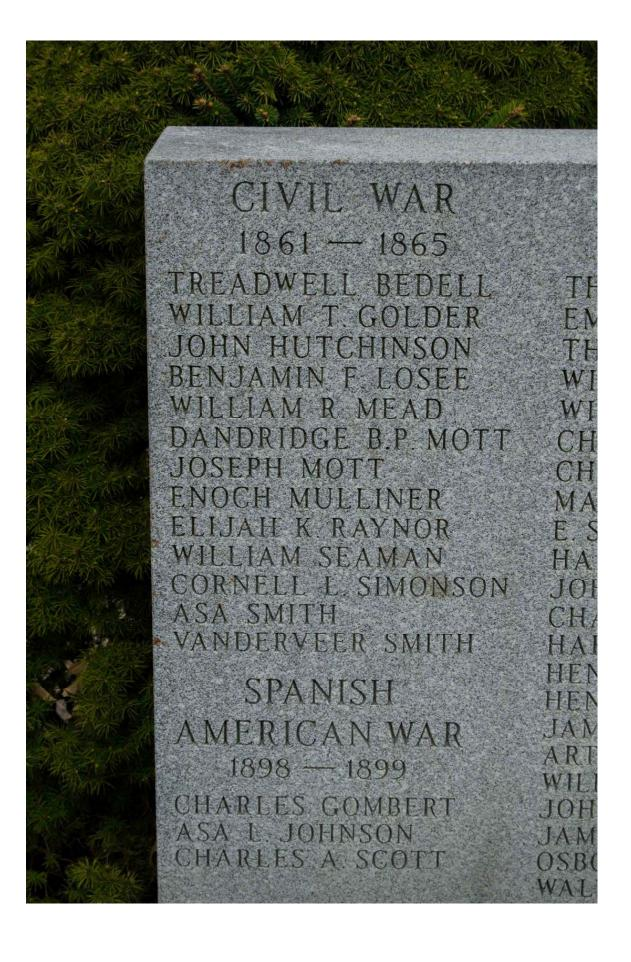
Walt Busch, PDC, Chair




Thank you for your help, and attention to detail. Sons of Union V


CIVIL WAR VETERANS OF THE National Civil War Memorials Committee








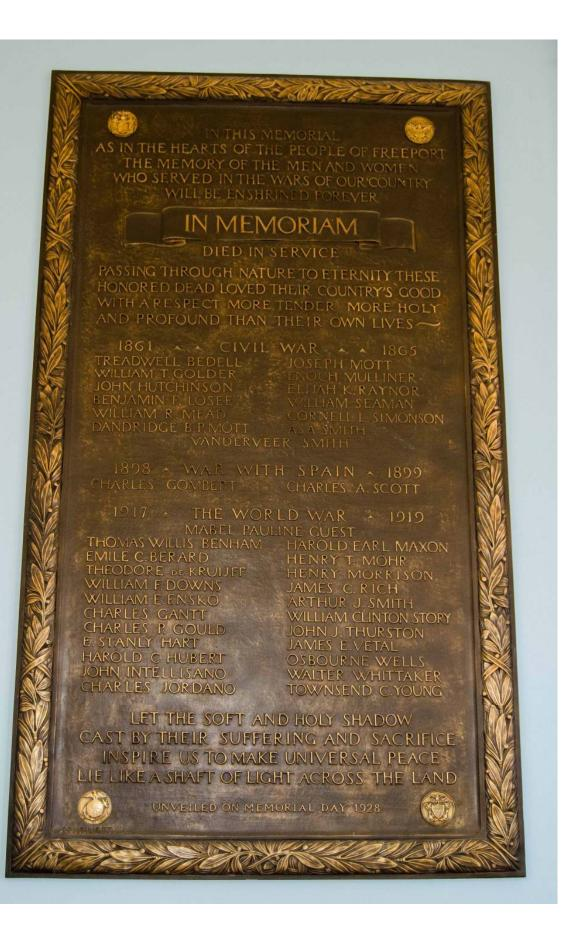

























CIVIL WAR

1861 - 1865

TREADWELL BEDELL
WILLIAM T GOLDER
JOHN HUTCHINSON
BENJAMIN F LOSEE
WILLIAM R MEAD
DANDRIDGE B.P MOTT
JOSEPH MOTT
ENOCH MULLINER
ELIJAH K RAYNOR
WILLIAM SEAMAN
CORNELL L SIMONSON
ASA SMITH
VANDERVEER SMITH

MA

HA


JOI


CH


ART

SPANISH
AMERICAN WAR
1898 — 1899
CHARLES GOMBERT
ASA L JOHNSON
CHARLES A SCOTT




















RESTING PLACE FOR LIDGE WHEN HERE AND THE RELIEVED AND A LINAL COME TO DEDUCATE A DORLES OF THE SHAPE SHAPE AND A LINAL COME TO DEPUCATE A DORLES OF THE SHAPE SHAPE AND THE SHAPE AND THE SHAPE SHAPE SHAPE SHAPE AND THE SHAPE WE SHAPE SHAPE

GETTYSBURG NOVEMBER 19, 1863.



