Sons of Union Veterans of the Civil War Dept. of California & Pacific



Civil War Memorial Assessment Form (Form CWM #61)

Used for periodic assessments of the condition of Grand Army of the Republic (GAR) and Civil War memorials in the Department of California & Pacific, SUVCW (includes California, Nevada and Hawaii)

> For more information please go to: http://www.suvpac.org/memorials.html

FORM CWM #61

Submitted 2 February 2005

PAGE 1 OF 4

	AR MEMORIAL		NT FORM
GAR	CANNON MONUN	CEMETERY CO	MPTON CA.
PLEASE:	WOODLAWN		
 Type or print, u 	sing a ball-point pen, when	filling out this form. Le	egibility is critical.
 Do not guess a 	t the information. An answe	er of, "Unknown," is m	ore helpful.
 Include a photo 	graph of each viewable side a	nd label it with name & d	
			- Thank You.
Type of Memor		•	
	vith Sculpture	$\underline{\times}$ Monument with	
Monument with	hout Sculpture	Historical Marke	r Plaque
Affiliation		*	
Affiliation	Name & No. <u>SHILOH Po</u> Name & No	ST#60 ,	M.O.L.L.U.S.
WRC (Corps	Name & No	······	X Other Allied Order
SUVCW (Camp I	lame & No)	(Please describe below)
	Name & No. SPECIFICD BUT		
x Other: No7	SPECIFIED BUT	NOTED	
Original Dedicatio	Date 1938 ?		Il newspaper archives for a
local paper's article that	would have information on the first your findings with full identification of	dedication ceremony and/or o	ther facts on the memorial.
The Memorial is c			
The Memorial is c Street/Road addre		BREENLEAF	ETERY- RANGE 1 BLOCK 4 BLVD. LOS ANGELES
The Memorial is <i>c</i> Street/Road addre City/ Village _ <i>Com</i>	wrrently located at: ss or site location 	GREENLEAF County	ETERY- RANGE 1 BLOCK 4 BLVD. ROT 114
The Memorial is <i>c</i> Street/Road addre City/ Village The front of the M Government Body	work wrrently located at: SS or site location Township emorial faces: North Agency, or Individual Owner (GREENLEAF County South E	ETERY- BLVD. BLVD. COS ANGELES ast X West (CANNON emorial is located in) FUEL 64
The Memorial is <i>c</i> Street/Road addre City/ Village <u>Com</u> The front of the M Government Body, Name <u>MOOD</u>	work wrently located at: SS or site location Township emorial faces: North Agency, or Individual Owner (ALUM CEMETERY	GREENLEAF GREENLEAF County South E	ETERY- SRANGE 1 BLOCK 4 BLVD. PLOT 11 4 LOS ANGELES
The Memorial is <i>c</i> Street/Road addre City/ Village <u>Com</u> The front of the M Government Body, Name <u>W0094</u> Street Address <u>/</u>	Work wrently located at: ss or site location PTON Township emorial faces: North Agency, or Individual Owner (ALUN CEMETERY TIS GREEN LEAF 13LV	County County County County South County E	ETERY- RANGE 1 BLVD. ROS ANGELES ast <u>X</u> West (ANNON emorial is located in) ENERGY D/MANAGES BY (EMERGY LA
Street/Road addre City/ Village <u>Com</u> The front of the M Government Body, Name <u>Mood</u> Street Address <u>Com</u>	Work wrrently located at: ss or site location <u>PTDN</u> Township emorial faces: North Agency, or Individual Owner (ALUN CEMETERY TIS GREENLEAF ISLN DN	GREENLEAF County County SouthE	ETERY- RANGE 1 BLVD. ROS ANGELES ast X West (ANNON emorial is located in) EVER 64 D/MANAGES BY (ENER LA
The Memorial is c Street/Road addre City/ Village <u>Con</u> The front of the M Government Body, Name <u>Wood</u> Street Address <u>Con</u>	Work wrrently located at: ss or site location <u>PTDN</u> Township emorial faces: North Agency, or Individual Owner (ALUN CEMETERY TIS GREENLEAF ISLN DN	GREENLEAF County County SouthE	ETERY- RANGE 1 BLVD. ROS ANGELES ast X West (ANNON emorial is located in) EVER 64 D/MANAGES BY (ENER LA
The Memorial is c Street/Road addre City/ Village <u>Con</u> The front of the M Government Body, Name <u>MOOD</u> Street Address <u>Com</u> City <u>Com</u> Contact Person <u>C</u>	Work wrently located at: ass or site location amorial faces: North Agency, or Individual Owner (ALUN CEMETERY TIS GREENLEAF BLV DN REGINALD DURAN PARTY ADMINISTRA s been moved, please list for	GREENLEAF GREENLEAF County South E of <u>private cemetery</u> that Me Dept./Div. <u>OWNER</u> D. State <u>CA</u> Zip Co Telephone (714) TOR (3 10)-	ETERY- RANGE 1 BLVD. ROS ANGELES ast <u>X</u> West (ANNON emorial is located in) ENERGY D/MANAGES BY (EMERGY LA
The Memorial is c Street/Road addre City/ Village <u>Com</u> The front of the M Government Body, Name <u>W0004</u> Street Address <u>Com</u> City <u>ComP</u> Contact Person <u>S</u> St the Memorial ha	Work wrently located at: ass or site location amorial faces: North Agency, or Individual Owner (ALUN CEMETERY TIS GREENLEAF BLV DN REGINALD DURAN PARTY ADMINISTRA s been moved, please list for	GREENLEAF GREENLEAF County South E of <u>private cemetery</u> that Me Dept./Div. <u>OWNER</u> D. State <u>CA</u> Zip Co Telephone (714) TOR (3 10)-	ETERY- RANGE 1 BLVD. ROS ANGELES ast X West (ANNON emorial is located in) EVER 64 D/MANAGES BY (ENER LA
The Memorial is c Street/Road addre City/ Village <u>Com</u> The front of the M Government Body, Name <u>W0004</u> Street Address <u>Com</u> City <u>ComP</u> Contact Person <u>S</u> St the Memorial ha	Work wrently located at: ass or site location amorial faces: North Agency, or Individual Owner (ALUN CEMETERY TIS GREENLEAF BLV DN REGINALD DURAN PARTY ADMINISTRA s been moved, please list for	GREENLEAF GREENLEAF County South E of <u>private cemetery</u> that Me Dept./Div. <u>OWNER</u> D. State <u>CA</u> Zip Co Telephone (714) TOR (3 10)-	ETERY- RANGE 1 BLVD. ROS ANGELES ast X West (ANNON emorial is located in) EVER 64 D/MANAGES BY (ENER LA
The Memorial is c Street/Road addre City/ Village <u>Con</u> The front of the M Government Body, Name <u>Wood</u> Street Address <u>Com</u> City <u>Com</u> Contact Person <u>2</u> 3 ¢0 If the Memorial ha	Work wrently located at: SS or site location PTDN Township emorial faces: North Agency, or Individual Owner (ALUN CEMETERY TS GREENLEAF 13LV DN REGINALD DURAN PARTY ADMINISTRA S been moved, please list for WARTY ADMINISTRA	GREENLEAF GREENLEAF County South E of <u>private cemetery</u> that Me Dept./Div. <u>OWNER</u> D. State <u>CA</u> Zip Co Telephone (714) TOR (3 10)-	ETERY- RANGE 1 BLVD. ROS ANGELES ast X West (ANNON emorial is located in) EVER 64 D/MANAGES BY (ENER LA
The Memorial is c Street/Road addre City/ Village <u>Com</u> The front of the M Government Body, Name <u>Wood</u> Street Address <u>Com</u> City <u>Com</u> Contact Person <u>C</u> B If the Memorial ha <i>UNIX NO</i>	Lurrently located at: ass or site location Approx	GREENLEAF GREENLEAF County County South E of private cemetery that Me Dept./Div. Owner Dept./Div. Owner State CA Zip Co Telephone (714) Tora (310) Cormer location(s)	$ETERY - \begin{cases} RANGC 1 \\ BLOCK 4 \\ PLOT 11 \\ KOT 11 \\ PLOT $
The Memorial is c Street/Road addre City/ Village <u>Con</u> The front of the M Government Body, Name <u>Wood</u> Street Address <u>Com</u> City <u>Com</u> Contact Person <u>2</u> 3 <i>R</i> 0 If the Memorial ha <i>UNIX MO</i>	Work wrently located at: SS or site location PTDN Township emorial faces: North Agency, or Individual Owner (ALUN CEMETERY TS GREENLEAF 13LV DN REGINALD DURAN PARTY ADMINISTRA S been moved, please list for WARTY ADMINISTRA	GREENLEAF GREENLEAF County County South E of private cemetery that Me Dept./Div. OWNER Dept./Div. OWNER Dept./Di	$ETERY - \begin{cases} RANGC 1 \\ BLOCK 4 \\ PLOT 11 \\ KOT 11 \\ PLOT $
The Memorial is c Street/Road addre City/ Village <u>Con</u> The front of the M Government Body, Name <u>Wood</u> Street Address <u>Com</u> City <u>Com</u> Contact Person <u>2</u> 3 ¢0 If the Memorial ha <i>UNIKN</i> 00 Physical Detai Material of Monument of	Lurrently located at: SS or site location Township emorial faces: North Agency, or Individual Owner (ALUN CEMETERY TS GREENICAF 13LV DN REGIMALD DURAN PARTY ADMINISTRA S been moved, please list for WARTY ADMINISTRA S been moved, please list for WARTY ADMINISTRA	GREENLEAF GREENLEAF County County South E of private cemetery that Me Dept./Div. OWNER Dept./Div. OWNER Dept./Di	$ETERY - \begin{cases} RANGC 1 \\ BLOCK 4 \\ PLOT 11 \\ KOT 11 \\ PLOT $
The Memorial is c Street/Road addre City/ Village <u>Con</u> The front of the M Government Body, Name <u>Wood</u> Street Address <u>Com</u> City <u>Com</u> Contact Person <u>2</u> 3 <i>R</i> 0 If the Memorial ha <i>UNIX MO</i>	Lurrently located at: SS or site location Township emorial faces: North Agency, or Individual Owner (ALUN CEMETERY TS GREENICAF 13LV DN REGIMALD DURAN PARTY ADMINISTRA S been moved, please list for WARTY ADMINISTRA S been moved, please list for WARTY ADMINISTRA	GREENLEAF GREENLEAF County County South E of private cemetery that Me Dept./Div. OWNER Dept./Div. OWNER Dept./Di	$ETERY - \begin{cases} RANGC 1 \\ BLOCK 4 \\ PLOT 11 \\ KOT 11 \\ PLOT $
The Memorial is c Street/Road addre City/ Village <u>Con</u> The front of the M Government Body, Name <u>Wood</u> Street Address <u>Com</u> City <u>Com</u> Contact Person <u>2</u> 3 <i>R</i> 0 If the Memorial ha <i>UNIX MO</i>	Lurrently located at: SS or site location Township emorial faces: North Agency, or Individual Owner (ALUN CEMETERY TS GREENICAF 13LV DN REGIMALD DURAN PARTY ADMINISTRA S been moved, please list for WARTY ADMINISTRA S been moved, please list for WARTY ADMINISTRA	GREENLEAF GREENLEAF County County South E of private cemetery that Me Dept./Div. OWNER Dept./Div. OWNER Dept./Di	$ETERY - \begin{cases} RANGC 1 \\ BLOCK 4 \\ PLOT 11 \\ KOT 11 \\ PLOT $

SUVCW -- CIVIL WAR MEMORIAL ASSESSMENT FORM (CWM #61)

3 *

©1997 Sons of Union Veterans of the Civil War, a Corporation.

	CANNON
	Material of the Sculpture = Stone X Concrete Metal Undetermined
	If known, name specific material (color of granite, marble, etc.) UNKNOWN
	If the Sculpture is of metal, is it solid cast or "hollow?"
	Material of Plaque or Historical Marker / Tablet =
	Material of Cannon =BronzeIron - Consult known Ordnance Listing to confirm Markings on muzzle = <i>Nove</i>
,	Markings on Left Trunion NONE Right Trunion NONE
	Is inert ammunition a part of the Memorial? <u>No</u> If so, describe
see (
ENCLOSED PAGE ->	Approximate Dimensions (indicate unit of measure) - taken from tallest / widest points Monument or Base: Height Width Depth or Diameter Sculpture: Height Width Depth or Diameter
l	-
	For Memorials with multiple Sculptures, please record this information on a separate
	sheet of paper for each statue and attach to this form. Please describe the "pose" of
	each statue and any weapons/implements involved (in case your photos become
	separated from this form). Thank you!
	Markings/Inscriptions (on stone-work / metal-work of monument, base, sculpture)
	Maker or Fabricator mark / name? If so, give name & location found
	The "Dedication Text" is formed: <u>X</u> cut into material raised up from material face
	Record the text (indicate any separation if on different sides) Please use additional sheet if necessary.
	EAR
	GAR
	Environmental Setting
	(The general vicinity and immediate locale surrounding a memorial can play a major role in its overall condition.)
	Type of Location
	X Cemetery Park Plaza/Courtyard
	"Town Square" Post Office School
~	Municipal Building State Capitol Other:
	Courthouse College Campus
	Traffic Circle

> This form may be photocopied.

General Vicinity	
Rural (low population, open land) Town	Suburban (residential, near city) _X_ Urban / Metropolitan
Immediate Locale (check as many as may ap	ply)
X Industrial	<u>X</u> Commercial
Street/Roadside within 20 feet	Tree Covered (overhanging branches)
Protected from the elements (canopy or e	nclosure, indoors)
X Protected from the public (fence or other t	parrier)
Any other significant environmental factor	THERE IS A FENCE AROUND
CEMETERY PROPERTY - THIS	IS ALL.

PAGE 3 OF 4

Condition Information

3

Structural Condition (check as many as may apply)

SUVCW -- CIVIL WAR MEMORIAL ASSESSMENT FORM (CWM #61)

The following section applies to Monuments with Sculpture, and Monuments without Sculpture - including the base for Monuments with Cannon. Instability in the sculpture and its base can be detected by a number of factors. Indicators may be obvious or subtle. Visually examine the sculpture and its base.

	Sculpture	Base
If hollow, is the internal support unstable/exposed? (look for signs of exterior rust) Any evidence of structural instability? (look for cracked joints, missing mortar or caulking or plant growth) Any broken or missing parts? (look for elements (i.e., sword, musket, hands, arms, etc missing due to vandalism, fluctuating weather conditions, etc.) Any cracks, splits, breaks or holes? (also look for signs of uneven stress & weakness in the material)	NO NO YES-CABA BROKE NONE	NO TILTED A NO NORC
Surface Appearance (check as many as may apply) Black crusting White crusting Etched, pitted, or otherwise corroded (on metal) Metallic staining (run-off from copper, iron, etc.) Organic growth (moss, algae, lichen or vines) Chalky or powdery stone Granular eroding of stone Spalling of stone (surface splitting off) Droppings (bird, animal, insect remains) Other (e.g., spray paint graffiti) - Please describe	Sculpture <u>No</u> NO NO NO VES SINDS-	Base NO A V NO A
CANNON & BASE HEAVILY COATED W	ITH PANNT.	BUT

DISPITE ALL THE LOOKS 6000 YEARS

Does water collect in recessed areas of the Memorial? ____Yes ____No _X_Unable to tell

SUVCW -- CIVIL WAR MEMORIAL ASSESSMENT FORM (CWM #61)

PAGE 4 OF 4

Surface Coating

Does there appear to be a coating?	X Yes	No	Unable to determine
If known, identify type of coating.			
Gilded X Painted Var	rnished	Waxed	Unable to determine
	Yes 🗙		Unable to determine
		-> COATED	BUT HEAVY -

Basic Surface Condition Assessment (check one)

Y Overall Description

Briefly describe the Memorial (affiliation / overall condition & any concern not already touched on). MONUMENT IS LOCATED IN CEMETERY REPORTED TO BE SECOND OLDEST IN LOS ANGELES AREA, APPROX DATE OF ESTABLISHMENT - 1869. THE PLACE HAS BEEN THE CENTER OF CONTROVERSY OVER THE PAST FEW YEARS - MISMANAGE MENT-TARETANERS TOLD ME IT IS DUE FOR COMPLETE GROUNDS RENOVATION IN A FREW MONTHS.

Supplemental Background Information

In addition to your on-site survey, any additional information you can provide on the described Memorial will be welcomed. Please label each account with its source (author, title, publisher, date, pages). Topics include any reference to the points listed on this questionnaire, plus any previous conservation treatments - or efforts to raise money for treatment. Thank you.

Inspector Identification Date of On-site Survey 2-2-2005	Floyd L. Farrar 12550 E. Carson St. #59 Hawaiian Gardens, CA 90716-2014
Your Name FLOYD FARRAR	
Address 12550 E. CARSON JT.	59 City HAWAIIAN GARDENS
State <u>CA</u> Zip Code <u>90716</u> Tel	lepho

Please send this completed form to:

Todd A. Shillington, PCC



Thank you for your help, and attention to detail.


SONS OF UNION VETERANS OF THE CIVIL WAR National Civil War Memorials Committee * THE DEMOGRAPICS OF THE ENTRE AREA HAVE CHANGED DRAMATICALLY IN THE LAST TEN YEARS. RIGHT NOW, IN MY OPINION, WE SHOULD NOT SPENDA LARGE AMMOUNT OF VOLUNTEER TIME OR DONATED MONEY HERE. MOST PEOPLE OF THE COMMUNITY PROBABLY HAVE NO IDEA WHAT 'GAR' EVEN MEANS.


> This form may be photocopied.

2/4/2005 OVERALL DESCRIPTION COMP MONT. -ICA I HAVE BEEN UNABLE TO FIND ANY HISTORY OF THIS MONUMENT. THE CEMETERY HAS NO RECORDS AT ALL-SOMEWHERE DOWN THE LINE I MAY STUMBLE ON INFO & WHEN I DO, I WILL PASS ITON. I SUSPECT SHILDH POST 60 RECORDS (IF THEY EXIST) WOULD TELL SUMETHING. RIGHT NOW I AM ALMOST BURNED OUT DOING aiion Gerder 90716-3014 ASSESMENTS -.... 12650 K. EVERGREEN IN LA HAS NO WGODLAWN RECORDS-


2/4/2005 #2 SUPPLIMENTAL INFO_ SUPPLIMENTAL INFO. WOODLAWN COMPTON CA_ EVERGREEN SAID THEY HAVE I HAVE BEEN INABLE TO FIND ANY HISTORICAL NO RECORDS FOR WOODLAWN, NOR DOES THE PAPER TRAIL OF THIS MONUMENT AFORE MENTIONED ATTY. EXCEPT A SMALL PARAGRAPH ON PAGE 59 OF A BOUK JORRY BUT THIS IS NOW CALLED " THE BEAT OF THE DRUM" A DEAD END-By DON MCDOWELL -PUBLISHED IN 1993. I WAS TOLD THAT EVERGREEN Emensey IN LA (EST. 1877) frai @ 204 No. EVERGREEN AVE. LOS ANGELES CA 90033-3654 Floyd L. Farrar 12550 E. Carson St. #59 HAD ADMIN OF WOODLAWN. Hawaiian Gardens, CA 90716-2014 I CALLED & THEY SAID AN ATTORNEY @ 818-760-0100 HAD CONTROL/NOW. * EVER 69 EEL


GAR MONUMENT FM 61 MONUMENT DIMENTIONS






Hawaiian Gardens, CA 90716-2014








Photos by Floyd Farrar, SUV Sec-Historian-Treasurer Sedgwick-Granger Camp 17, Santa Ana/Tustin CA Date: February 3, 2005

Floyd L. Farrar 12550 E. Carson St. #59 Hawaiian Gardens, CA 90716-2014 Photos by Floyd Farrar, SUV Sec-Historian-Treasurer Sedgwick-Granger Camp 17, Santa Ana/Tustin CA Date: February 3, 2005



Floyd L. Farrar 12550 E. Carson St. #59 Hawaiian Gardens, CA 90716-2014




GAR Memorial Woodlawn Cemetery Compton CA View looking west

GAR Memorial Woodlawn Cemetery Compton CA View looking east

GAR MONUMENT ASSESMENT-FORM 61 DIMENSIONS








Photos by Floyd Farrar, SUV Sec-Historian-Treasurer Sedgwick-Granger Camp 17, Santa Ana/Tustin CA Date: February 3, 2005



F. L. Farrar, US Navy Veteran USS Inflict (MSO-456) 1958-62 12550 E. Carson St. Spc #59 Hawaiian Gardens CA90716-201 Photos by Floyd Farrar, SUV Sec-Historian-Treasurer Sedgwick Granger Camp 17, Santa Ana/Tustin CA Date: February 3, 2005







GAR Memorial Woodlawn Cemetery Compton CA View looking west

GAR Memorial Woodlawn Cemetery Compton CA View looking east

