FORM CWM #61

## NATIONAL ORGANIZATION SONS OF UNION VETERANS OF THE CIVIL WAR

### CIVIL WAR MEMORIAL ASSESSMENT FORM

#### PLEASE:

- 1. Type or print, using a ball-point pen, when filling out this form. Legibility is critical.
- Do not guess at the information. An answer of, "Unknown," is more helpful. .Include a photograph of each viewable side and label it with name & direction of view.

- Thank You.

Monument without Sculpture  Historical Marginetic  Historical Margin	spaper archives for a local paper's
Affiliation  G.A.R. (Post Name & No	_ M.O.L.L.U.S ease describe below) .s
Affiliation  G.A.R. (Post Name & No	ease describe below)  spaper archives for a local paper's
G.A.R. (Post Name & No	ease describe below)  spaper archives for a local paper's
SUVCW (Camp Name & No	ease describe below)  spaper archives for a local paper's
WRC (Corps Name & No	Spaper archives for a local paper's
ASUVCW (Aux Name & No	spaper archives for a local paper's
DUVCW (Tent Name & No	spaper archives for a local paper's
	spaper archives for a local paper's
Original Dedication Date	spaper archives for a local paper's
Original Dedication Date	spaper archives for a local paper's
City/Village Colfax Township County W State Washington  The front of the Memorial faces: North South East X Wes  Government Body, Agency, or Individual Owner (of private cemetery that Memor Name Whitman County  Dept./Div. Whitman Co. Courthouse	
State Washington  The front of the Memorial faces: North South EastX Wes  Government Body, Agency, or Individual Owner (of private cemetery that Memoral Name Whitman County  Dept./Div Whitman Co. Courthouse	hitman
Government Body, Agency, or Individual Owner (of private cemetery that Memoral Name Whitman County Dept./Div. Whitman Co. Courthouse	
Street Address 404 N. Main Street Colfax State WA Zip Code 993	140
Telephone ( ) 509-397-4622	City
If the Memorial has been moved, please list former location(s).	

FORM CWM #61

# **Physical Details**

Material of Monument or base under a Sculpture or Cannon =Stone _X ConcreteMetal Undetermined If known name specific material (color of granite, marble, etc.)grey				
SUVCW CIVIL WAR				
Material of the Sculpture = Stone( If known, name specific material (color of gra If the Sculpture is of metal, is it solid cast of Appears to be 2 types of stone	anite, marble, etc.)			
Material of Plaque or Historical Marker / Ta	ablet =			
Material of Cannon =BronzeIron - Markings on muzzle =				
Markings on Left Trunion Is inert ammunition a part of the Memorial?	Right Trunion			
Is inert ammunition a part of the Memorial?	/ If so, describe			
Approximate Dimensions (indicate unit of Monument or Base: Height 2' Width Sculpture: Height 6' Width 16' tall obelisk	of measure) - taken from  6' Depth 6' Depth or Diame	r tallest / widest points or Diameter ter		
For Memorials with multiple Sculptures, ple for each statue and attach to this form. Ple weapons/implements involved (in case you Markings/Inscriptions (on stone-work / m	ease describe the "pose' ur photos become separ netal-work of monument	of each statue and any rated from this form). Thank you!		
Maker or Fabricator mark / name? If so, give	name & location found			
The "Dedication Text" is formed: X cut in	nto material raised u	up from material face		
Record the text (indicate any separation if or See accompanying photographs				
Environmental Setting (The general vicinity and immediate locale surrounding Type of Location	g a memorial can play a major	role in its overall condition.)		
Cemetery	Park	Plaza/Courtyard		
"Town Square"	Post Office	School		
Municipal Building	State Capitol	Other:		
X Courthouse	College Campus			
Traffic Circle	Library			

General Vicinity		
Rural (low population, open land)	Suburban (resider	4.5
X Town	Urban / Metropolit	an
Immediate Locale (check as many as may apply)  Industrial Commercial  Street/Roadside within 20 feetXTree Covered (or Protected from the elements (canopy or enclosure, including Protected from the public (fence or other barrier)  Any other significant environmental factor While is located right on Main Street	doors)	the monument
Condition Information		
Structural Condition (check as many as may apply)		
The following section applies to Monuments with Sculpture, and	Monuments without Sculpt	ture -
including the base for Monuments with Cannon. Instability in the	sculpture and its base can	be detected by a
number of factors, Indicators may be obvious or subtle. Visually	examine the sculpture and	its base.
	Sculpture	Base
If hollow, is the internal support unstable/exposed?	\$175-125	<u>11 7 12 1</u>
(Look for signs of exterior rust)	N	N
Any evidence of structural instability?  (Look for cracked joints, missing mortar or caulking or plant groups)		
Any broken or missing parts?	N	N
(Look for elements (i.e., sword, musket, hands, arms, etc mi	ssing	
due to vandalism, fluctuating weather conditions, etc.)	37	N
Any cracks, splits, breaks or holes?  (Also look for signs of uneven stress & weakness in the materi	al) N	
Surface Appearance (check as many as may apply)		
	Sculpture	Base
Black crusting	N	N
White crusting	_N_	N
Etched, pitted, or otherwise corroded (on metal)	N	N
Metallic staining (run-off from copper, iron, etc.)	N	N
Organic growth (moss, algae, lichen or vines)	<u>Y</u>	_N_
Chalky or powdery stone	- N	_N_
Granular eroding of stone	_N_	N N N N
Spalling of stone (surface splitting off)	Y   N   N   N   Y   Y   Y   Y   Y   Y	_N
Droppings (bird, animal, insect remains)	<u> </u>	_N_
Other (e.g., spray paint graffiti) - Please describe  Some very light bird droppings on the	shaliak partion	
bome very right bird droppings on the (	SPETTRY POLCTOIL	
Does water collect in recessed areas of the Memorial?	_Yes No _X Unabl	e to tell

FORM CWM #61

Surface Coating
-----------------

Does there appear to be a coating? Yes No _X Unable to determine	
f known, identify type of coating Gilded Painted Varnished Waxed Unable to determine	
s the coating in good condition? Yes No Unable to determine	
Basic Surface Condition Assessment (check one)	
n your opinion, what is the general appearance or condition of the Memorial? X Well maintained Vould benefit from treatment In urgent need of treatment Unable to determine	_
Overall Description	
Briefly describe the Memorial (affiliation / overall condition & any concern not already touched on).  Overall very well maintained, especially given its proximity	
to vehicle exhaust.	

# Supplemental Background Information

In addition to your on-site survey, any additional information you can provide on the described Memorial will be welcomed. Please label each account with its source (author, title, publisher, date, pages). Topics include any reference to the points listed on this questionnaire, plus any previous conservation treatments - or efforts to raise money for treatment. Thank you.

# Inspector Identification

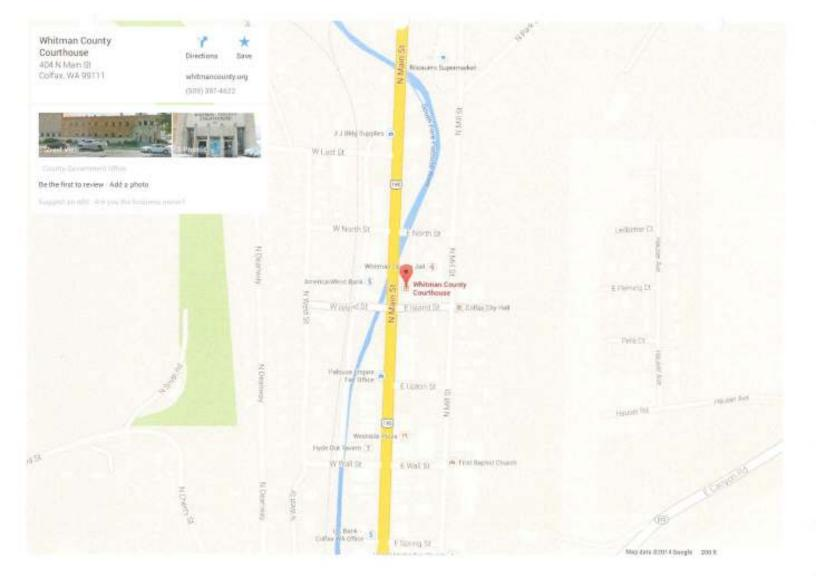
Date of On-site Survey 2 May 2014	
Your Name Cheri Casper & John Baz-Dresch	
Address 1220 W. 13th Ave.	City Spokane
State WA Zip Code 99204 Telephone (	
What Order or Organization is submitter a member of?	Lizbeth Turner Tent #4
0.70 000 80.80 80 81 80 83	DUVCW, 1861-1865
Please send this completed form to	Spokane, WA

Walt Busch, PDC, Chair




Thank you for your help, and attention to detail. Sons of Union V

CIVIL WAR VETERANS OF THE National Civil War Memorials Committee



Whitman County Courthouse Colfax, WA 2 May 2014



West side which faces Main Street; the building behind is the county courthouse.

NOTE: There is no "stair stepping" on the left side of the marker. That is a result of having to merge two photos (top and bottom shots) in order to get a complete picture. Because of the monument's proximity to Main Street, you can't get back far enough to get a complete picture in one photograph.


Inscriptions: [From the top down] Underneath the statue – GAR; GAR Insignia; Our Honored Dead; 1861-1865; A Tribute From the Citizens of Whitman Co.

From the Citizens of Whitman Ci

And Its Public Schools


1914

Whitman County Courthouse Colfax, WA 2 May 2014



South side

### Whitman County Courthouse Colfax, WA 2 May 2014




#### East side

Note: The monument has no "stair stepping," the sides are straight. This is the result of having to merge two photographs in order to capture the entire monument from this view as it is merely feet away from the courthouse and you can't step back far enough to get the entire image.

The only inscription is the "GAR" at the top.

Whitman County Courthouse Colfax, WA 2 May 2014



North side with "GAR" inscription at the top.

This shows the proximity to the courthouse, the public sidewalk, and Main Street which is denoted by the parked cars.



Staining on the base

Whitman County Courthouse Colfax, WA 2 May 2014



Staining or biological growth on the underside of the statue