# NATIONAL ORGANIZATION SONS OF UNION VETERANS OF THE CIVIL WAR CIVIL WAR MEMORIAL ASSESSMENT FORM

Type of Memorial (check all applicable)
✓ Monument <u>✓ with Sculpture</u> without Sculpture with Cannon standalone Cannon
Monument with Sculpture without Sculpture with Cannon standalone Cannon standalone Cannon Historical Marker Plaque Other ( flag pole, G.A.R. buildings, stained glass windows, etc.)
Affiliation
Affiliation
GAR MOLLUS SUVCW WRC ASUVCW Other
LGAR DUVCW Other
If known, record name and number of post, camp, corps, auxiliary, tent, circle or appropriate information of other groups:
SUVCW, pvt. John N. Eckes Camp #10
Original Dedication Date 1925 Please consult any/all newspaper archives for a local paper's article
<b>Original Dedication Date</b> 1925 Please consult any/all newspaper archives for a local paper's article that would have information on the <i>first</i> dedication ceremony and/or other facts on the memorial. Please submit a copy of your findings
with full identification of the paper & date of publication. Thank you.
Location
The Memorial is <i>currently</i> located at:
Street/Road address or site location_Memorial Park, located between 9th Avenue and Fuller Street
GPS Coordinates N 37.239974277470495 W -96.99330853069321
City/Village &/or Township Winfield
County Cowley State Kansas Zip Code 67156
The front of the Memorial faces: North South East West
Government Body, Agency, or Individual Owner
Name The City of Winfield
Dept./Div. Department of Parks and Public Land
Street Address 200 E 9th Avenue
City Winfield State Ks Zip Code 67156
Contact Person Eryn Ebach/ Gregg Talkington Telephone (620) 221-5520 ext
Is Memorial on the National Register of Historic PlacesYes _ ✓ _No ID # if known
Is Memorial on the National Register of Historic PlacesYes _ ✓ _No ID # if known
Is Memorial on the National Register of Historic PlacesYes _ ✓ _No ID # if known
For Monuments with/without sculpture:
For Monuments with/without sculpture: Physical Details
For Monuments with/without sculpture:  Physical Details  Material of Monument or base under a Sculpture or Cannon = Stone Concrete Metal Other
For Monuments with/without sculpture: Physical Details
For Monuments with/without sculpture:  Physical Details  Material of Monument or base under a Sculpture or Cannon = Stone Concrete Metal Other  If known, name specific material (color of granite, marble, etc.) Limestone, concrete, and granite
For Monuments with/without sculpture:  Physical Details  Material of Monument or base under a Sculpture or Cannon = Stone Concrete Metal Other

For Historic Marker or Plaque:
Material of Plaque or Historical Marker / Tablet = Limestone and granite
For Cannons with/without monument:
Material of Cannon = Bronze Iron Type of Cannon (if known) RifledYES NO
Markings: Muzzle Base Ring/Breech
Left Trunion Right Trunion Is inert ammunition a part of the Memorial? Yes No
Is inert ammunition a part of the Memorial? Yes No
[For camp/department monuments officer's use: Cannon on list of known ordnance] YesNo
For Other Memorials: (flag pole, G.A.R. buildings, stained glass windows, etc.)
An obelisk on a circular plaza honoring America's war dead.  What best describes the memorial
Materials of the Memorial  The obelisk is made of limestone. The circular plaza is concrete and granite.
Complete for All Memorials  Approximate Dimensions (indicate unit of measure) - taken from tallest / widest points
See attached plans Width Depth or Diameter (Addendum pages 9,10,11)
For Memorials with multiple Sculptures, please record this information on a separate sheet of paper for each statue (service, pose, etc and attach to this form. Please describe the "pose" of each statue and any weapons/implements involved (in case your photos become separated from this form). Thank you!
Markings/Inscriptions (on stone-work / metal-work of monument, base, sculpture)
Maker or Fabricator mark / name? If so, give name & location found
Please attach legible photographs of all text &/or Record the text in the space below. Please use the addendum – narrative sheet if necessary.
See attached photographs of text (Addendum page 4 and 5).

FORM CWM #61

Page 2

FORM CWM #61 PAGE 3

Environmental Setting (The general vicinity and immediate locale surrounding a memorial can play a major role in its overall condition.)	
Type of Location  Cemetery	er er
General Vicinity Rural (low population, open land) Suburban (residential, near city) Town✓ Urban / Metropolitan	
Immediate Locale (check as many as may apply) Industrial Commercial Street/Roadside within 20 feet Tree Covered (overhanging branches Protected from the elements (canopy or enclosure, indoors) Protected from the public (fence or other barries)	
Any other significant environmental factor	
[To detail the condition of a monument used the addendum form for Monument's Condition]	
Supplemental Background Information In addition to your on-site survey, any additional information you can provide on the described Memorial will be welcon Please label each account with its source (author, title, publisher, date, pages). Topics include any reference to the polisted on this questionnaire, plus any previous conservation treatments - or efforts to raise money for treatment.  Addendums attached to this electronic file are the Monument's Condition and the Narrative forms. Only the Monume Condition form is required if you are requesting grant money using form CWM-62 SUVCW Memorial Grant Application Form and Instructions.  Thank you.	oints ent's
Inspector Identification Date of On-site Survey 03/25/2021	
Your Name Paul Jones Address 606 North Iowa Strees	
City Oxford State Kansas Zip Code 67119	
Telephone E-Mail	
Are you a member of the Allied Orders of the G.A.R.? If so, which one? Yes, SUVCW, pvt. John N. Eckes Camp #10	
Please send this completed form to:  Walt Busch, PDC, Chair 1240 Konert Valley Dr. Fenton, MO 63026	
Thank you for your help, and attention to detail.	

Sons of Union Veterans of the Civil War - Civil War Memorials Committee.

Base

Sculpture

### SONS OF UNION VETERANS OF THE CIVIL WAR CIVIL WAR MEMORIAL ASSESSMENT FORM ADDENDUM - MONUMENT'S CONDITION

Completion of this form is required when requesting grant money using form CWM-62 SUVCW Memorial Grant Application Form and Instructions.

#### **Condition Information**

Structural Condition (check as many as may apply)
The following section applies to Monuments with Sculpture, and Monuments without Sculpture including the base for Monuments with Cannon, Instability in the sculpture and its base can be detected by a number of factors. Indicators may be obvious or subtle. Visually examine the sculpture and its base.

Any broken or missing par (Look for elements (i.e due to vandalism, fluct Any cracks, splits, breaks	ior rust) instability? s, missing mortar or caulking or plant growth ts? , sword, musket, hands, arms, etc missing uating weather conditions, etc.)		$\frac{\lambda}{\lambda}$	<u>X</u> X
Surface Appearance (che	eck as many as may apply)			_
Black crusting			Sculpture	Base
White crusting				
Etched, pitted, or otherwise				
Metallic staining (run-off fro				
Organic growth (moss, alg Chalky or powdery stone	ae, lichen of vines)		<del></del>	X
Granular eroding of stone				
Spalling of stone (surface s	splitting off)		7	X
Droppings (bird, animal, in:			•	
Other (e.g., spray paint gra	ffiti) - Please describe			
Surface Coating  Does there appear to be a If known, identify type of coating Gilded Painte Is the coating in good cond	d Varnished Waxed ition?Yes \(\setmix\) No Unable to	_Unable to determ	ine	
Well maintained	general appearance or condition of Would benefit from treatment	In urgent need of		
Briefly describe the Memori	al (affiliation / overall condition $\&'$ a	ny concern not alre	ady touched on)	).
Inspector's Name	Ofmo	Date 2	5MAR ZO	)21
ADDENDUM FORM CWM #61	>This form may be photocopied <	Q2007-2015 Sons of	Union Veterans of the	Civil War, a Corporation.


ADDENDUM 2 PAGE\_2 OF \_11


#### FORM CWM #61


## SONS OF UNION VETERANS OF THE CIVIL WAR CIVIL WAR MEMORIAL ASSESSMENT FORM ADDENDUM – NARRATIVE


[Generally used to record the text of monuments, but may be used for any other useful information, such as if the monument has been moved or if you have information about the day of dedication. May repeat use of page as often as necessary.]

treet/Road address or site location Memorial Park, located between 9th Avenue and Fuller Street  GPS Coordinates N 37.239974277470495 W -96.99330853069321				
City/Village and/or Township Winfi				
County Cowley	State Kansas	Zip Code 67156		
TEXT				
See attached photographs of text (Adden	dum page 4 and 5).			
ž.,				












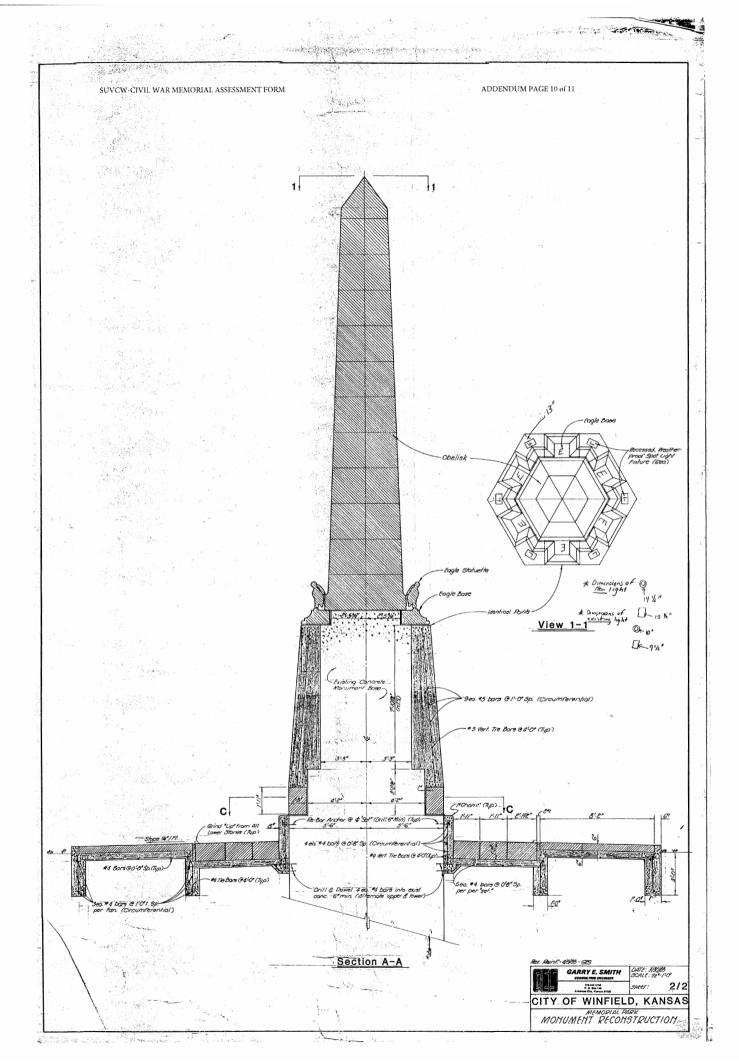


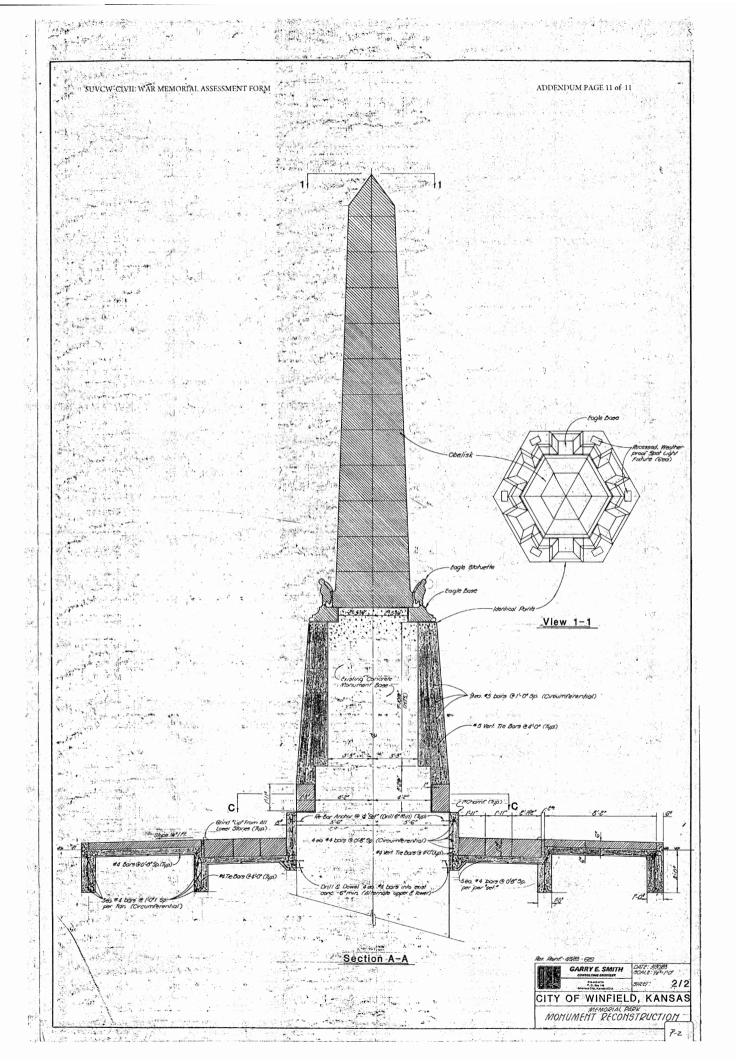












### SONS OF UNION VETERANS OF THE CIVIL WAR CIVIL WAR MEMORIAL FUND REQUEST

(FORM CWM #62)

# **REQUESTOR INFORMATION** (Please print or type) CAMP AND DEPARTMENT NAME: SUVCW, pvt. John N. Eckes Camp #10 NAME/ TITLE OF CONTACT PERSON: Eryn Ebach/ Gregg Talkington ADDRESS: 200 E. 9th Avenue CITY: Winfield ZIP CODE: 67156 PHONE(S. SIGNATURE: NAME OF MEMORIAL/MONUMENT Obelisk Monument in Memorial Park NAME. NUMBER & STREET ADDRESS OF CEMETERY OR OTHER LOCATION 998-900 Fuller Street, Winfield, KS 67156 LOCATION DESCRIPTION (i.e. corner of 3<sup>rd</sup> and Lincoln St) Memorial Park, located between 9th Avenue and Fuller Street. $_{\rm GPS\,N}$ 37.2399 $_{\rm W}$ -96.9931 $_{\rm City}$ Winfield <sub>State</sub> Kansas <sub>ZIP</sub> 67156 WAS FORM CWM-61: GAR MONUMENTS/CIVIL WAR MEMORIALS ASSSESSMENT SUBMITTED? Y $\frac{\mathsf{X}}{}$ N\_\_\_\_ \_\_\_EXISTING MONUMENT \_\_\_\_\_NEW MONUMENT \_\_\_\_LAST SOLDIER PROJECT RESTORATION COST \$ \$49,988.00 AMOUNT RAISED \$ REQUESTED \$ \$2,000.00 CHECK PAYABLE TO: The City of Winfield ADDRESS: 200 E. 9th Avenue CITY: Winfield State: Kansas ZIP CODE: 67156 Memorial Grant Committee Use Only Grant Request # \_\_\_\_\_ Amount Approved \$ \_\_\_\_\_ Approve Deny Table Name Committee Member Signature Date

Check box, sign, date & return completed email to Committee Chair, who will send to National Treasurer for payment.

CWM Form 62 - Oct 2015 Page 2

#### MONUMENT/ MEMORIAL INFORMATION

WHEN WAS IT BUILT: 1925 WHO OWNS IT: The City of Winfield
WHO IS FINANCIALLY RESPONSIBLE? The City of Winfield
ARE MATCHING CONTRIBUTIONS AVAILABLE? No FROM WHERE: N/A
ARE OTHER SOURCES OF FUNDS AVAILABLE? Yes FROM WHERE: The City and community
partners are seeking funding from other sources. The City has the ability to cover some costs
WAS A GRANT FROM THE SUVCW PREVIOUSLY RECEIVED FOR THIS PROJECT? No  DATE: N/A AMOUNT: N/A
All previously painted surfaces of the monument need to have existing paint removed. After surface preparation, the face of all previously coated stone needs to be patched and repaired. Following repairs, surfaces must be given two coatings of elastomeric exterior coating.  All existing stone joints must have existing sealant removed and replaced with a
polyurethane rubber sealant, tooled to a neat, watertight condition. Cracks in the limestone surface of the monument must be repaired with injection grout. Horizontal joints on the monument need to be cleaned of all dirt and debris and resealed. Deteriorated or fractured stone must be removed and replaced.
WHO EVALUATED THE NEED FOR THE WORK AND WHAT ARE THEIR QUALIFICATIONS? P. Jones, SUVCW
Patrick Steward, Director of Public Improvements- Structural Engineer/Professional Engineer
WHO WILL DO THE DESCRIBED WORK, AND WHAT ARE THEIR QUALIFICATIONS? Mid-Continental Resto-
ration Co.,INC MCR has over 70 years of experience in the masonry and restoration industries.
WHO WILL RECEIVE FUNDS IF GRANTED? The City of Winfield
LIST WHAT THE CAMP/DEPARTMENT HAS AND/OR WILL DO TO ACCOMPLISH THE PROJECT
The Winfield community acknowledges the significance of the memorial and the need to honor
our service members. Therefore, the City of Winfield has included restorations to Memorial Park in its 2020 Master Plan for Parks, Trails and Recreation. The Department of Public Improvements,
in cooperation with John N. Eckes Camp #10, has engaged MCR to identify necessary restoration activities and will continue to work with restoration experts to complete the war memorial project.



April 28, 2021

Brian C. Pierson, PDC



Dear Mr. Pierson,

The Winfield community acknowledges the significance of war memorials and the need to honor Union service members. Memorial Park is one of the City's largest public spaces, bringing citizens and out of town visitors together to pay their respects. Currently, the monument in Memorial Park needs significant repairs. The City has included restorations to Memorial Park in its 2020 Master Plan, but the costs of the monument repairs are significant, and completing the project will require additional funding.

The City of Winfield and the newly formed SUVCW, Pvt. John N. Eckes Camp #10 of Cowley County, Kansas asks your committee and the SUVCW Civil War Monument Fund to consider the monument in Memorial Park for a restoration grant. I have enclosed our application, the original building plans, and photos for review. Please let me know if you require supplemental information or have questions for the Camp or City.

I appreciate your thoughtful and kind consideration,

Eryn Ebach

E. Elin

Community Development Planner

**Enclosures** 

CITY HALL 200 ENinth • PO Box 646 Winfield, KS 67156-0646 620.221.5500 ph 620.221.5590 fx OPERATIONS CENTER 2701 EN inth • PO Box 646 Winfield, KS 67156-0646 620.221.5600 ph 620.221.5591 fx