NATIONAL ORGANIZATION SONS OF UNION VETERANS OF THE CIVIL WAR

CIVIL WAR MEMORIAL ASSESSMENT FORM

PLEASE:

- 1. Type or print, using a ball-point pen, when filling out this form. Legibility is critical.
- 2. Do not guess at the information. An answer of, "Unknown," is more helpful. .Include a photograph of each viewable side and label it with name & direction of view.

- Thank You.

Type of Memorial X Monument with Sculpture Monument with Cannon Monument without Sculpture Historical Marker Plaque Other (flag pole, G.A.R. buildings, stained glass windows, etc.)
Affiliation G.A.R. (Post Name & No. Timothy O. Howe Post 241) SUVCW (Camp Name & No. Corporal Patrick Coyne Comp 1) WRC (Corps Name & No. ASUVCW (Aux Name & No. DUVCW (Tent Name & No. LGAR (Circle Name & No. Other
Original Dedication Date Memorial Day 1917 Please consult any/all newspaper archives for a local paper's article that would have information on the <i>first</i> dedication ceremony and/or other facts on the memorial. Please submit a copy of your findings with full identification of the paper & date of publication. Thank you.
Location The Memorial is currently located at: Street/Road address or site location L-Road Hillside Cometery City/Village Kinsley Township Kinsley County Edwards State K5
The front of the Memorial faces: 🔀 North South East West
Government Body, Agency, or Individual Owner (of private cemetery that Memorial is located in) Name North Edwards County Cemetery District Dept./Div.
Street Address 424 West 3rd St Kinsley City Ko State 67547Zip Code Contact Person Emily White Telephone () 620 659-2775
Emile (2) to Telephone () 62-8 - 2776 Contact Person
If the Memorial has been moved, please list former location(s).

Physical Details

Material of Monument or base under a Sculpture or Cannon =Stone Concrete Metal Undetermined If known, name specific material (color of granite, marble, etc.)
SUVCW Civil War
Material of the Sculpture = Stone X Concrete Metal Undetermined If known, name specific material (color of granite, marble, etc.) concrete If the Sculpture is of metal, is it solid cast or "hollow?" n/a
Material of Plaque or Historical Marker / Tablet =
Material of Cannon =BronzeIron - Consult known Ordnance Listing to confirm Markings on muzzle =
Markings on Left Trunion Right Trunion If so, describe
is mert ammunitorral part of the Memorian?n so, describe
Approximate Dimensions (indicate unit of measure) - taken from tallest / widest points Monument or Base: Height 8 1/2 Width 10 Depth 0 or Diameter Sculpture: Height 15 1/2 Width Depth or Diameter 2 ()
For Memorials with multiple Sculptures, please record this information on a separate sheet of paper for each statue and attach to this form. Please describe the "pose" of each statue and any weapons/implements involved (in case your photos become separated from this form). Thank you!
Markings/Inscriptions (on stone-work / metal-work of monument, base, sculpture) Maker or Fabricator mark / name? If so, give name & location found
The "Dedication Text" is formed: cut into material raised up from material face
Record the text (indicate any separation if on different sides) Please use additional sheet if necessary.
Environmental Setting (The general vicinity and immediate locale surrounding a memorial can play a major role in its overall condition.) Type of Location
X Cemetery Park Plaza/Courtyard "Town Square" Post Office School Municipal Building State Capitol Other: Courthouse College Campus Traffic Circle Library

General Vicinity		
X Rural (low population, open land)	Suburban (residen	
Town	Urban / Metropolita	an
Immediate Locale (check as many as may apply)		
Industrial Commercial		
Street/Roadside within 20 feet Tree Covered (o	verhanging branches)	
Protected from the elements (canopy or enclosure, inc	oors)	
Protected from the public (fence or other barrier)		
Any other significant environmental factor	riently inside	
Any other significant environmental factor Commetal building protecting	monument while	-
it is being repaired		
Condition Information		
Structural Condition (check as many as may apply)		
The following section applies to Monuments with Sculpture, and	Monuments without Sculpt	ıre -
including the base for Monuments with Cannon. Instability in the		
number of factors. Indicators may be obvious or subtle. Visually		
	Sculpture	Base
If hollow, is the internal support unstable/exposed?		
(Look for signs of exterior rust)	7	, ·
Any evidence of structural instability?		×
(Look for cracked joints, missing mortar or caulking or plant gro	owth)	
Any broken or missing parts? (Look for elements (i.e., sword, musket, hands, arms, etc mi	owth)	
due to vandalism, fluctuating weather conditions, etc.)	saing /	V
Any cracks, splits, breaks or holes?	×	×
(Also look for signs of uneven stress & weakness in the materi	al)	
Surface Appearance (check as many as may apply)		
	Sculpture	Base
Black crusting		
White crusting		
Etched, pitted, or otherwise corroded (on metal)		/
Metallic staining (run-off from copper, iron, etc.)		/
Organic growth (moss, algae, lichen or vines)	/	
Chalky or powdery stone	_ /	
Granular eroding of stone	 /	
Spalling of stone (surface splitting off)	<u> </u>	
Droppings (bird, animal, insect remains)	/_	
Other (e.g., spray paint graffiti) - Please describe	•	
many layers of paint		
- 		
		
Does water collect in recessed areas of the Memorial?	Yes 🗶 No Unable	e to tell

Surface Coating
Does there appear to be a coating? Yes No Unable to determine If known, identify type of coating. Gilded X Painted Varnished Waxed Unable to determine Is the coating in good condition? Yes X No Unable to determine
Basic Surface Condition Assessment (check one)
In your opinion, what is the general appearance or condition of the Memorial? Well maintained Would benefit from treatment Unable to determine
Overall Description
Briefly describe the Memorial (affiliation / overall condition & any concern not already touched on).
See attach mants
Supplemental Background I

Supplemental Background II

In addition to your on-site survey, any additional information you can provide on the described Memorial will be welcomed. Please label each account with its source (author, title, publisher, date, pages). Topics include any reference to the points listed on this questionnaire, plus any previous conservation treatments - or efforts to raise money for treatment. Thank you.

Inspector Identification

Date of On-site Survey 3/2/2014	
Your Name Doug mcGovern	
Address 100 West 20th Ave	City Hutchinson
State K5 Zip Code 67502 Telephone	
What Order or Organization is submitter a member of?	SUVEW Dept - Konsas

Please send this completed form to

Walt Busch, PDC, Chair



Thank you for your help, and attention to detail. Sons of Union V

CIVIL WAR VETERANS OF THE National Civil War Memorials Committee

CWM#61 Civil War Memorial Assessment Form Attachments

Attachments include"


- Photos
 Monument Overview
 Side Panels
 Statues
 Goddess
 Restoration protection
- Randall M. Thies, Civil War Valor in Concrete, Kansas Historical Society publication, Pages 164 ff, https://www.kshs.org/publicat/history/1999autumn_thies.pdf , retrieved 3/1/2014
- National Register of Historic Places Registration Form: Kinsley Civil War Monument, Listing 047-2860-0011, Listed Jan 31, 2008.



The Kinsley Civil War Monument (1917) is located at the center of the 32.5 acre Hillside Cemetery northwest of Kinsley, Kansas. The monument is situated between two "soldiers' plots" that are both thirty feet square. It is thought that this location was chosen for the monument as a way to honor the buried soldiers and embellish their plots. This concrete multi-figure monument features a large square base with bas-reliefs that supports a central shaft with four military figures surrounding. It is topped by a "Winged Victory", which is typical of the allegorical figures often placed atop multi-figure monuments.

The basic structure is concrete with the overall dimension being 10' x 10' x 25' high. The base measures 8 1/2 feet square by 7 feet high. There is a cinder core in the base with a concrete substructure over the cinder. The concrete "skin" is 1/2 to 3/4 inch thick.


Side Panels



On each side of the base there is a depiction in relief of servicemen in action: a cavalry scene on the west face, a group of infantrymen on the south, an artillery scene on the east, and a naval vessel (perhaps the well-known *Monitor*) is shown on the north face.

Many layers of waterproof paint have been applied to the relief panels on the base in an effort to protect the monument from weather. This has negatively impacted the panels as it has diminished the depth of relief.

Statues



At each of the four corners of the base there is a standing figure: an infantryman, a sailor, an artilleryman, and a cavalryman.

The infantry figure is missing its rifle, left hand, and possibly the scabbard and bayonet. The cavalry figure has damage to the brim of his cap and some minor chipping, while the sailor has damage to his face and cap. The cap of the artillery figure is also damaged, while his right forearm and cannon swab are missing.

Goddess



The "Winged Victory" sitting atop the central shaft faces north toward the majority of soldiers buried nearby.

There appears to be little damage to the "Winged Victory" figure or the column, which she surmounts.


Restoration protection





Exterior Interior

A metal building has been erected around the monument to provide protection while it is being reconstructed. The long-term presence (and structure) of a protective building will be evaluated when the reconstruction is completed.





















SONS OF UNION VETERANS OF THE CIVIL WAR CIVIL WAR MEMORIAL FUND REQUEST

(FORM CWM #62)

REQUESTOR INFORMATION

(Please print or type)

	/ CONTROL OF THE MALE.	-poral Patrick Coyne, Camp, Dept of Kansas		
ADDRESS:	10 n ct	han Birket		
	777 N	Silver Sprins Blud, Apt 1516		
CITY:	wichite	, KS 67212		
STATE:		ZIP CODE:		
NAME OF CON	TACT PERSON: Do	g mcGovern		
ADDRESS:	100 6	est 20th		
CITY:	Hutchinson			
STATE:	KS	ZIP CODE: 67502		
PHONE(S):				
NAME OF MEN	iorial: Kinsley	civil war memorial		
		or other location description, such as, corner of 3 rd and Lincoln Street)		
L Roa	d HillsideKem			

WHO IS FINANCIALLY RES	SPONSIBLE FOR IT: North EdwardsCounty Cemetery District
ARE MATCHING FUNDS A	VAILABLE? FROM WHERE:
	FUNDS AVAILABLE? Yes FROM WHERE:
AMOUNT BEING REQUES	red:
WAS A GRANT PREVIOUS	LY RECEIVED FOR THIS PROJECT? No
DATE RECEIVED	AMOUNT (\$)
TOTAL COST OF RESTOR	AMOUNT (\$)ATION PROJECT:
	NDS ARE NEEDED FOR (Be specific, use continuation sheet, if necessary)
	ED FOR THE WORK, AND WHAT ARE THEIR QUALIFICATIONS?
	RIBED WORK, AND WHAT ARE THEIR QUALIFICATIONS:
	tion Services - Rosto-aution act Fort Larned Natil History
WHO WILL RECEIVE THE	FUNDS, IF GRANTED? (if other than requestor, provide complete mailing address) _ ThEdwards County Cometery District Wast 3rd Street, Kinsley KS 67547
4-24	wast 3rd Street, Kinsley KS 67547
FORM PREPARED BY:	Dag McGovern
ADDRESS:	100 West 20th Ave
CITY, STATE, ZIP:	Hutchinson, KS 67502
SIGNATURE:	De malen