PI FASE.

NATIONAL ORGANIZATION

SONS OF UNION VETERANS OF THE CIVIL WAR

CIVIL WAR MEMORIAL ASSESSMENT FORM

 Type or print, using a ball-point pen, when filling out this form. Legibility is critical. Do not guess at the information. An answer of, "Unknown," is more helpful. Include a photograph of each viewable side and label it with name & direction of view. Thank You. 			
Type of Memorial			
Monument with SculptureMonument with Cannon Monument with Cannon Historical Marker Plaque			
Affiliation G.A.R. (Post Name & No)M.O.L.L.U.S. W.R.C. (Corps Name & No)Other Allied Order SUVCW (Camp Name & No) (Please describe below) DUVCW (Tent Name & No) Other:			
Original Dedication Date Please consult any/all newspaper archives for a local paper's article that would have information on the <i>first</i> dedication ceremony and/or other facts on the memorial. Please submit a copy of your findings with full identification of the paper & date of publication. Thank you.			
Location The Memorial is currently located at: ON KINGS CAMFON ROAD ABOUT 2.5 MILES WES Street/Road address or site location OF HWY 395 FROM STATE CAPITAL City/Village CARSON CITY Township County WASHOE The front of the Memorial faces: ★ North South East West			
Government Body, Agency, or Individual Owner (of private cemetery that Memorial is located in) Name State Historic Preservation office Dept./Div. Street Address 7/6 N. CANSON ST. B City CARSON CITY State NV Zip Code 8970/ Contact Person Telephone (775) 687-8393			
If the Memorial has been moved, please list former location(s)			
Physical Details Material of Monument or base under a Sculpture or Cannon =Stone Concrete Metal Undetermined If known, name specific material (color of granite, marble, etc.)			

Material of the Sculpture =StoneConcreteMetalUndetermined If known, name specific material (color of granite, marble, etc.)If the Sculpture is of metal, is it solid cast or "hollow?"
Material of Plaque or Historical Marker / Tablet = PAINTED STEEL, ALMINUM
Material of Cannon =BronzeIron - Consult known Ordnance Listing to confirm Markings on muzzle =
Approximate Dimensions (indicate unit of measure) - taken from tallest / widest points Monument or Base: Height Width Depth or Diameter Sculpture: Height Width Depth or Diameter For Memorials with multiple Sculptures, please record this information on a separate sheet of paper for each statue and attach to this form. Please describe the "pose" of
each statue and any weapons/implements involved (in case your photos become separated from this form). Thank you!
Markings/Inscriptions (on stone-work / metal-work of monument, base, sculpture) Maker or Fabricator mark / name? If so, give name & location found
The "Dedication Text" is formed: *Cut into material raised up from material face Record the text (indicate any separation if on different sides) Please use additional sheet if necessary. "ESTABLISHED ONE-HALE MILE TO THE NORTH IN OCTOSER OF 1864, CAMP NYE SERVED AS THE HOME BASE FOR THE MEN OF COMPANIES DANDE, IST NEVADA VOUNTŒRCAVALRY, DVRING THE CIVIL WAR. TROOPERS FROM CAMP NYE TOOK AN ACTIVE PART IN PROTECTING SETTIBLE FROM INDIAN ATTACKS AND COMPANY D SUFFERED THE CALY TWO COMPAT DEATHS INCURRED BY MEVADA VAITS DVRING THE WAR IN THE BATTLE AT TABLE MONTAIN IN THE TUSCARDRA RANGE IN ELKO COUNTY IN MAY 20, (865. CAMP NYE WAS DEACTIVATED IN AVKVST OF 1865 AND MAN AND NATURE HAVE OBYTISHATED ALL VESTIGES OF THE BARBACKS, STABLES AND OTHER FACILITIE
Environmental Setting (The general vicinity and immediate locale surrounding a memorial can play a major role in its overall condition.)
Type of Location Cemetery Park Plaza/Courtyard "Town Square" Post Office School Municipal Building State Capitol Other: ALONG Courthouse College Campus Traffic Circle Library Plaza/Courtyard School Other: ALONG LINGS CANYON CALSON CITY, NV.

General Vicinity Rural (low population, open land) Town	Suburban (residential, ne Urban / Metropolitan	ar city)		
Immediate Locale (check as many as may apply) Industrial Commercial Street/Roadside within 20 feet Tree Covered (overhanging branches) Protected from the elements (canopy or enclosure, indoors) Protected from the public (fence or other barrier) Any other significant environmental factor				
Condition Information				
Structural Condition (check as many as may apply) The following section applies to Monuments with Sculpture, and Monuments without Sculpture including the base for Monuments with Cannon. Instability in the sculpture and its base can be detected by a number of factors. Indicators may be obvious or subtle. Visually examine the sculpture and its base.				
NIA	Sculpture	Base		
If hollow, is the internal support unstable/exposed? (look for signs of exterior rust)	residence	******		
Any evidence of structural instability? (look for cracked joints, missing mortar or caulking or plant groups)	growth)			
Any broken or missing parts? (look for elements (i.e., sword, musket, hands, arms, etc due to vandalism, fluctuating weather conditions, etc.)	missing			
Any cracks, splits, breaks or holes? (also look for signs of uneven stress & weakness in the material)	terial)	-		
Surface Appearance (check as many as may	apply) Sculpture	Base		
Black crusting White crusting	- Managaran			
Etched, pitted, or otherwise corroded (on meta	1)	*********		
Metallic staining (run-off from copper, iron, etc.				
Organic growth (moss, algae, lichen or vines)	natural and a second			
Chalky or powdery stone	A	-		
Granular eroding of stone Spalling of stone (surface splitting off)	such a production of			
Droppings (bird, animal, insect remains)	- Nan-Brigary Agency Ag	-		
Other (e.g., spray paint graffiti) - Please descr	be	-		
Does water collect in recessed areas of the Memorial?YesNoUnable to tell				

Surface Coating Does there appear to be a coating?YesNoUnable to determine If known, identify type of coatingGildedPaintedVarnishedWaxedUnable to determine Is the coating in good condition?YesNoUnable to determine
Basic Surface Condition Assessment (check one) In your opinion, what is the general appearance or condition of the Memorial? Well maintained Would benefit from treatment In urgent need of treatment Unable to determine
Overall Description Briefly describe the Memorial (affiliation / overall condition & any concern not already touched on).
Supplemental Background Information In addition to your on-site survey, any additional information you can provide on the described Memorial will be welcomed. Please label each account with its source (author, title, publisher, date, pages). Topics include any reference to the points listed on this questionnaire, plus any previous conservation treatments - or efforts to raise money for treatment. Thank you.
Inspector Identification Date of On-site Survey 12 SEPT 2003 Your Name JENFREY VALLANT, CW MEMORIALS OFFICER Address 529-7TH STREET City SPARKS State M Zip Code 89431 Telephone I GENERAL WILLIAM PASSMORE CARLIN CAMP 25 DEPARTMENT OF CALIFORNA AND PACIFIC
Please send this completed form to:
Todd A. Shillington, PCC

Thank you for your help, and attention to detail.

SONS OF UNION VETERANS OF THE CIVIL WAR National Civil War Memorials Committee



Search Q

Divisions

Department Happenings

Special Features

About Us

Contact Us

Department of Cultural Affairs

State Historic Preservation Office



Camp Nye

Nevada Historical Marker 235

Location:

- Carson River Basin, near Carson City, Nevada.
- Located on Kings Canyon Road, 2.5 miles west of the Capitol Building.

CAMP NYE

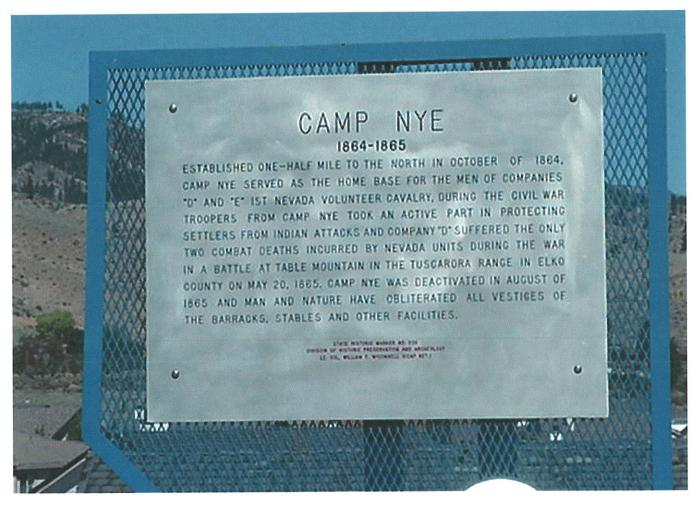
Established one-half mile to the north in October of 1864, Camp Nye served as the home base for the men of Companies D and E, 1st Nevada Volunteer Cavalry, during the Civil War. Troopers from Camp Nye took an active part in protecting settlers from Indian attacks and Company D suffered the only two combat deaths incurred by Nevada Units during the War in a battle at Table Mountain in the Tuscarora Range in Elko County on May 20, 1865. Camp Nye was deactivated in August of 1865 and man and nature have obliterated all vestiges of the barracks, stables and other facilities.



Go back a page


Modified: 9/5/2002


Location: http://dmla.clan.lib.nv.us/docs/shpo/markers/mark_235.htm





CAMP NYE TO DAY!





LEOKING WEST AT CAMP NYE NEWAST